

# Introduction

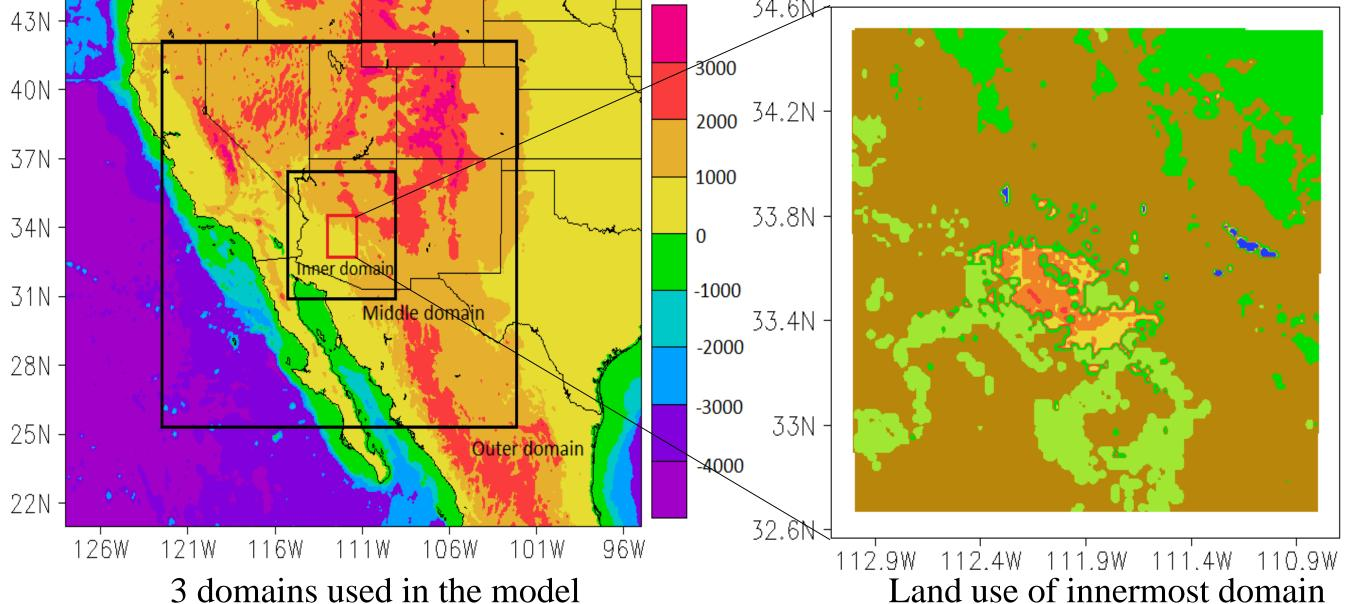
The land use and land cover (LULC) changes due to urbanization play a vital role in local climate change. The replacement of the natural surfaces with manmade structures modifies the surface energy and water budgets of the environment. This is responsible for the urban climate change of places like Phoenix which is one of the fastest growing cities in the U.S. To understand the underlying physics of urban climate modeling, indepth knowledge is needed on the impact of various urban landscape characteristics on the urban climate.

For realistic representation of urban climate, Weather Research and Forecast (WRF) model with urban energy-water processes developed by Wang and Co-workers, based on the single layer urban canopy model (UCM) is used.

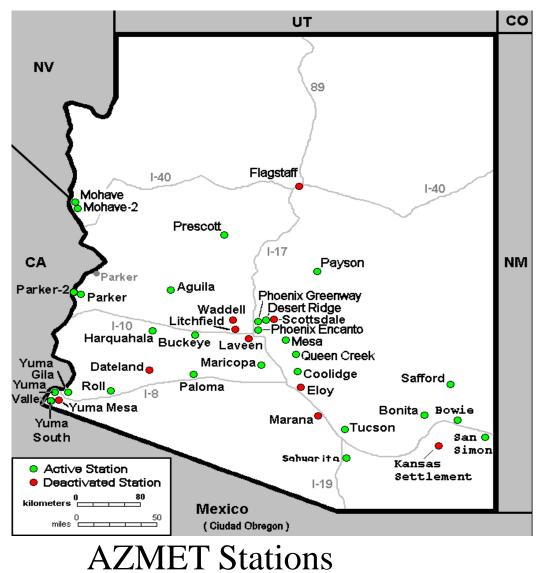
### Methods


Application of WRF Simulation incorporating UCM:

- Domains:
- Simulation Period: July, 2012
- LULC data:
- NLCD2006
- Innermost domain: Phoenix Metropolitan City



- Rural sites: Buckeye, Desert Ridge
- Urban sites: Encanto, Greenway, Mesa

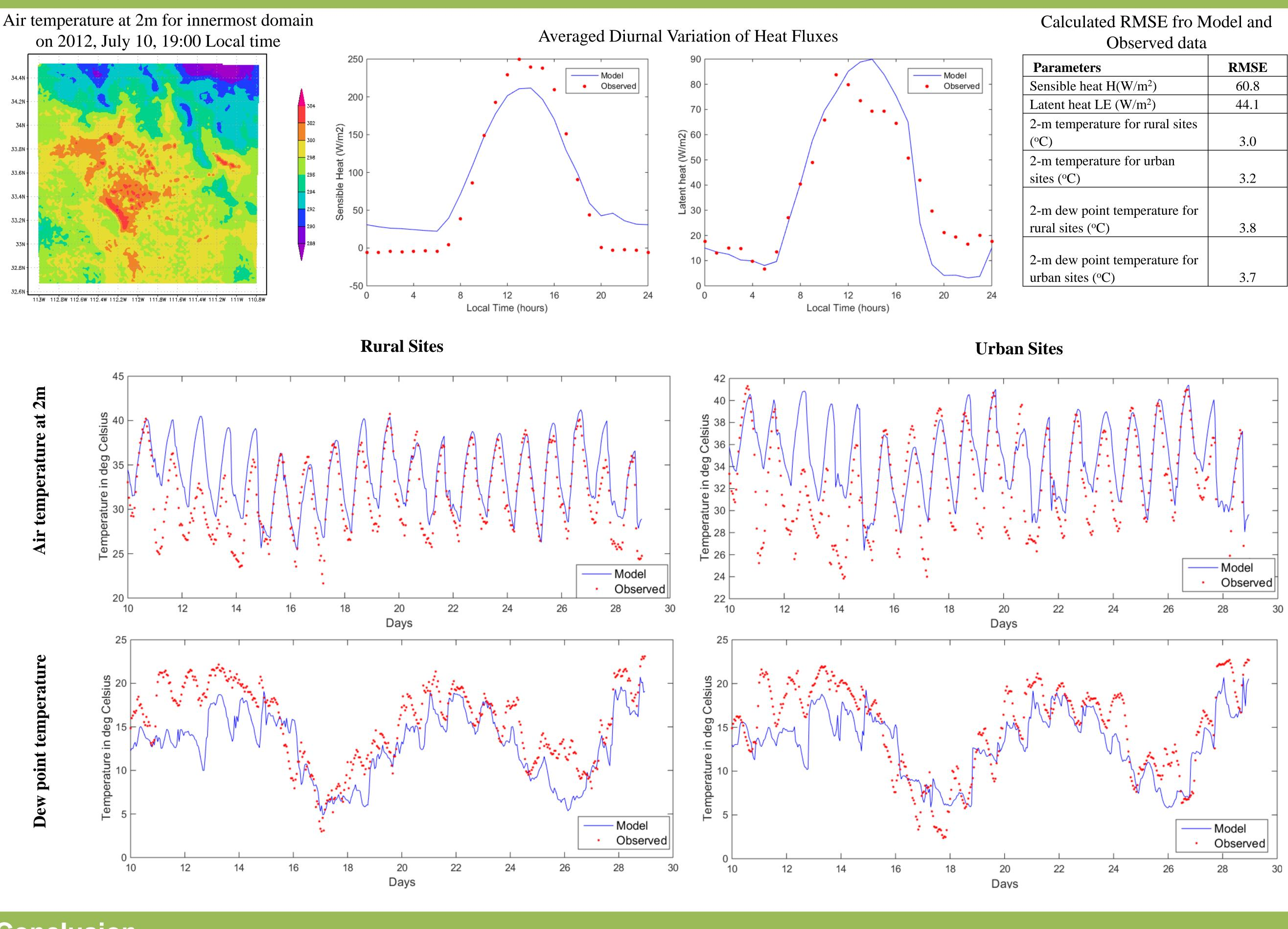


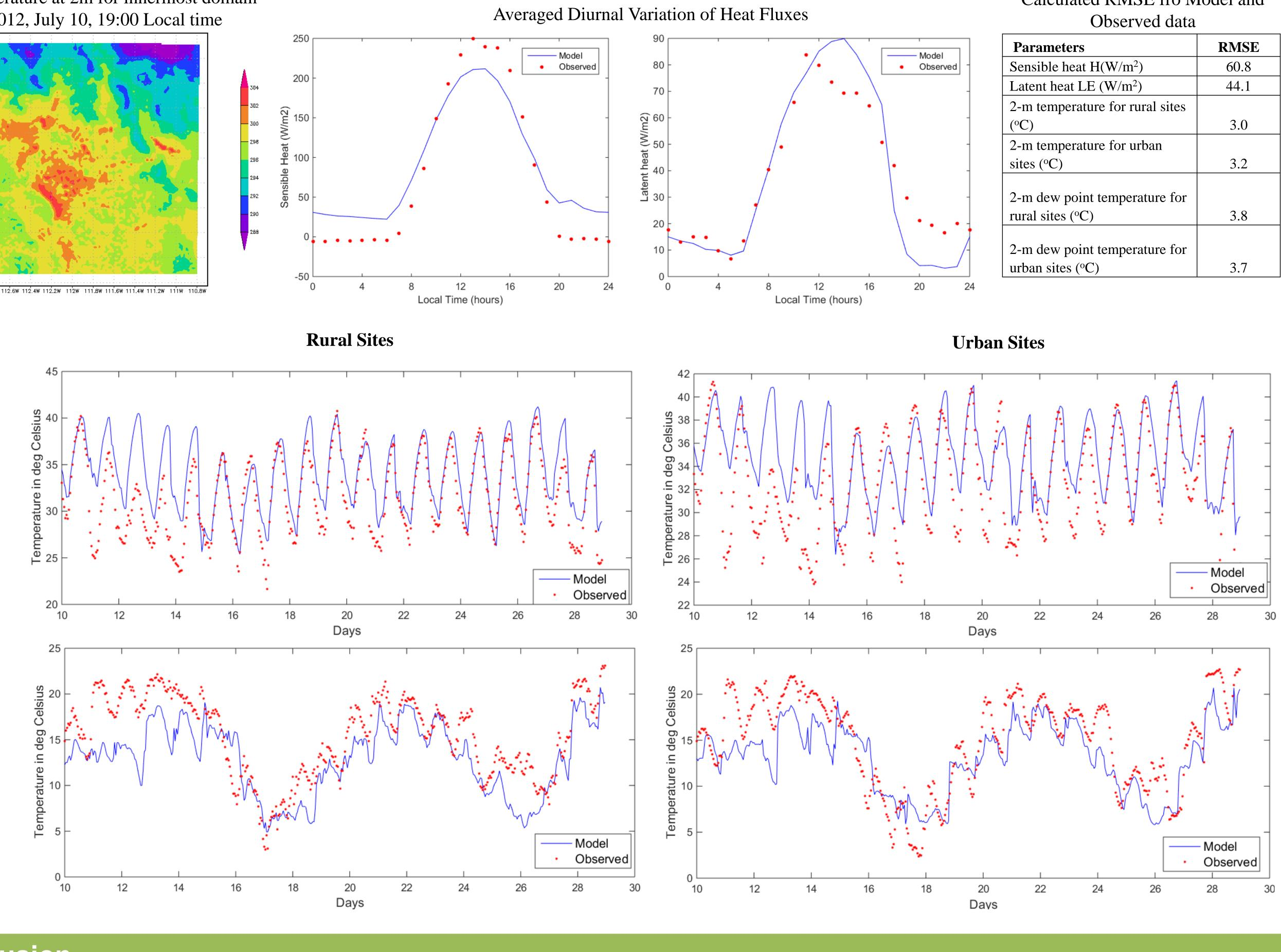


CAPLTER flux tower

# **Assessing Impact of Landscape Characteristics on Urban Hydroclimate** Upreti, R., Wang ZH. and Yang J; School of Sustainable Engineering and Built Environment

#### Results





### 3 nested domains; 32km, 8km and 2km resolution

Cropland Shrubland Forest Urban Hi Urban

## Conclusion

The results from model nearly approximates and follows the trend of observation data. The high differences between the observed data and result from model are the days with precipitation, which WRF hasn't simulated correctly. The comparison of air temperature between urban and rural sites show difference of approximately 1 unit. This comparison is based upon the different land use surrounding sites. Future works will include impacts of urban morphology and anthropogenic heat input in the urban climate.

#### References

Wang ZH\*, Bou-Zeid E and Smith JA (2013) A coupled energy transport and hydrological model for urban canopies with evaluation using a wireless sensor network. Quarterly Journal of the Royal Meteorological Society, 139: 1643-1657. doi:10.1002/qj2032. Yang J., Wang Z., Chen F., et al. (2015). Enhancing Hydrologic Modelling in the Coupled Weather Research and Forecasting–Urban Modelling System. Boundary layer Meteorology, 2014.

