## CENTRAL ARIZONA – PHOENIX LTER (DEB-9714833) LAND-USE CHANGE AND ECOLOGICAL PROCESSES IN AN URBAN ECOSYSTEM OF THE SONORAN DESERT

Annual Progress Report, 1999-2000 (Project Year 3)

COMPILED BY BRENDA SHEARS NANCY GRIMM LAUREN KUBY CINDY ZISNER KATHLEEN STINCHFIELD NANCY JONES

FROM PROJECT REPORTS SUBMITTED BY MICHAEL APPLEGARTH RAMON ARROWSMITH LAWRENCE BAKER ANTHONY BRAZEL ELIZABETH BURNS MARK COMPTON TIMOTHY CRAIG JENNIFER EDMONDS MONICA ELSER JANA FRY CORINNA GRIES NANCY GRIMM EDWARD HACKETT DIANE HOPE MADHUSUDAN KATTI GLEN KRUTZ CHRIS MARTIN PETER MCCARTNEY NANCY MCINTYRE AMY NELSON SAMUEL SCHEINER EYAL SHOCHAT MILTON SOMMERFELD BROOK STABLER WILLIAM STEFANOV ART STILES JEAN STUTZ JIANGUO WU YING XU

Submitted to the National Science Foundation via Fastlane, November 17, 2000

## CENTRAL ARIZONA – PHOENIX LTER (DEB-9714833) LAND-USE CHANGE AND ECOLOGICAL PROCESSES IN AN URBAN ECOSYSTEM OF THE SONORAN DESERT

## Annual Progress Report, 1999-2000 (Project Year 3

## TABLE OF CONTENTS

| I.   | GENERAL INFORMATION ABOUT CAP LTER   | 1  |
|------|--|--|
| П.   | HIGHLIGHTS OF RESEARCH ACTIVITIES<br>Survey 200: Interdisciplinary Core Long-Term Monitoring<br>Remote Sensing and Patch Typology<br>Hierarchical Patch Dynamics Model (HPDM)<br>Geosciences and Engineering<br>Land-Use Change<br>Primary Production and Organic Matter Dynamics<br>Populations<br>Transport and Retention of Materials<br>Disturbance<br>Human-Environment Feedbacks<br>Information Management | 1<br>2<br>3<br>4<br>5<br>5<br>5<br>7<br>9<br>9<br>11     |
| III. | RESEARCH FINDINGS<br>Survey 200: Interdisciplinary Core Long-Term Monitoring<br>Remote Sensing and Patch Typology<br>Hierarchical Patch Dynamics Model (HPDM)<br>Geosciences and Engineering<br>Primary Production and Organic Matter Dynamics<br>Populations<br>Transport and Retention of Materials<br>Human-Environment Feedbacks<br>Literature Cited   | 12<br>12<br>13<br>13<br>13<br>13<br>13<br>17<br>20<br>22 |
| IV.  | RESEARCH TRAINING AND DEVELOPMENT  | 23   |
| V.   | EDUCATIONAL AND OUTREACH ACTIVITIES  | 24   |
| VI.  | CONTRIBUTIONS<br>Contributions within Disciplines<br>Contributions to Other Disciplines<br>Contributions to Human Resources Development<br>Contribution to Resources for Research and Education<br>Contributions beyond Science and Engineering  | 25<br>25<br>27<br>28<br>28<br>29                         |
| VII. | PRODUCTS<br>Publications in Refereed Journals<br>Publications – Book Chapters<br>Publications – Other<br>Grant Awards and Proposals Submitted<br>Professional Presentations at Regional, National, and International Conferences<br>Community Outreach Presentations and other Miscellaneous Activities  | 30<br>30<br>31<br>32<br>32<br>32<br>42                   |

Table of Contents, CAP LTER Annual Report, 2000 (continued)

| (<br>1<br>7<br>(<br>)<br>)<br>)<br>)<br>)<br>)<br>)<br>)<br>)<br>)<br>)<br>)<br>)<br>)<br>)<br>)<br>)<br>) | Community Outreach Publications, News Articles about CAP LTER, and<br>Other Non-Standard Publications<br>nternal Publications, Reports, and Presentations<br>Fheses and Dissertations, in Progress and Completed<br>Collections<br>Web Sites<br>Datasets                    | 42<br>44<br>45<br>45<br>46<br>46 |
|--|---|----------------------------------|
| Ι  | PARTICIPANTS<br>ndividuals<br>Partner Organizations   | 47<br>47<br>51                   |
| Appendix   | A. List of Active Projects 1999-2000 (not included with NSF version)  | 52                               |
|  | LIST OF FIGURES   |                                  |
| Figure 1.  | Map of the CAP LTER study area showing the 200 sites randomly<br>Selected for long-term monitoring of a range of ecological variables.  | 3                                |
| Figure 2.  | Mean (+SE) taxonomic richness (left Y-axis) and number of individuals (right Y-axis) by land-use type. Letters denote significant differences (Tukey's test, $\alpha = 0.05$ ).   | 14                               |
| Figure 3.  | Stacked bar diagram of trophic structure by land-use type.  | 14                               |
| Figure 4.  | The mean number of 3 species of adult bruchid beetles that emerged from pods collected from 5 sites in the desert and 5 urban sites in the Phoenix metropolitan area.   | 16                               |
| Figure 5.  | The mean number of eggs oviposited by <i>Mimosestes amicus</i> on pods collected from urban and desert sites in a choice experiment. Two pods from each sites were placed in an experimental area with a mated female, and the number of eggs were recorded after 48 hours. | 16                               |
| Figure 6.  | The mean mass of pods collected from Blue Palo Verde, <i>Cercidium floridum</i> from 10 sites in the Phoenix metropolitan area.   | 16                               |
| Figure 7.  | The mean proportion of eggs that produced adult <i>Mimosestes amicus</i> , from pods collected at 10 sites in the Phoenix metropolitan area.  | 16                               |
|  | LIST OF TABLES  |                                  |
| Table 1.   | WMP data for the latest 11-month sampling period (July 1999-May 2000) at 2 main input sites and the output integrator site downstream of the CAP urban ecosystem.   | 19                               |
| Table 2.   | Annual wet and dry deposition (in kg ha <sup>-1</sup> yr <sup>-1</sup> ) for NO <sub>3</sub> -N, NH <sub>4</sub> -N and DOC for 4 sites along a gradient from the urban core to outlying desert, over a 12-month period starting in late June 1999.                         | 19                               |
| Table 3.   | Wet and dry deposition rates of NO <sub>3</sub> -N (in mg m <sup>-2</sup> d <sup>-1</sup> ) for all 8 monitoring sites between mid Oct 1999 and late June 2000.   | 19                               |

## CENTRAL ARIZONA – PHOENIX LTER (DEB-9714833) LAND-USE CHANGE AND ECOLOGICAL PROCESSES IN AN URBAN ECOSYSTEM OF THE SONORAN DESERT

Annual Progress Report, 1999-2000 (Project Year 3) (Submitted to NSF via Fastlane, November 17, 2000.)

## I. GENERAL INFORMATION ABOUT CAP LTER

The CAP LTER project is a multifaceted study aimed at answering the question, "How does the pattern of development of the city alter ecological conditions of the city and its surrounding environment, and vice versa?" Central to answering this question is understanding how land-use change is driven by societal decisions, how these decisions alter ecological pattern and process, and how changes in ecological conditions further influence human decision-making. Of the 24 sites funded under the nationwide LTER program, Phoenix and Baltimore are the only 2 established specifically to study urban areas.

Initial projects began in spring 1998 to synthesize data, develop long-term monitoring methodology, conduct short- and long-term experiments and develop frameworks for modeling structure and patch typology. In the past year, we completed a long-term monitoring survey at 200 randomly selected points across the Phoenix metropolitan area and have moved toward establishing 10 to 12 permanent monitoring sites.

This year's report provides updates on our core effort, new and continuing projects, educational outreach programs, and project management activities. The CAP LTER All Scientists Council continues to meet monthly in a forum focusing on current research (open to all interested parties) and an Executive Committee meets as needed (usually biweekly) to establish and review policy, select postdoctoral associates, and allocate resources. We have enlarged our Executive Committee to include scientists from a broader range of disciplines in order to enhance communication among the various project participants, effectively replacing the Management Leadership Council, which has not met as frequently as originally envisioned. Our winter poster symposium continued with 30 presentations and featured Steward Pickett, BES LTER, as the keynote speaker. This year, due to the LTER All Scientist Meeting, we replaced our summer summit with a more informal gathering to present posters to be displayed at Snowbird. CAP LTER participants attended the All Scientists' Meeting en force contributing 13 posters and 8 workshops. Thirty-five total attendees included 13 social scientists, 2 earth scientists, 1 engineer, and 2 education specialists in addition to 17 life scientists.

For the first 3 project years, 97 faculty, 4 outside scientists (e.g., from USGS and MAG), 10 postdoctoral scholars, 73 graduate students, 24 undergraduates (including 9 summer REU students), 32 professional, technical, and office staff, 59 pre-college teachers, and 88 volunteers have been or currently are actively involved in CAP LTER projects. Project descriptions and previous annual progress reports can be viewed on the CAP LTER Web site (http://caplter.asu.edu/).

## **II. HIGHLIGHTS OF RESEARCH ACTIVITIES FOR YEAR 3**

Activities in Year 3 centered on establishing a rational, spatially based monitoring program. Based on our experience in the previous 2 years, we were able to determine the important variables to be monitored, sampling frequencies, and the temporal and spatial scales (in grain and extent) of monitoring. We have continued to acquire existing data to better understand the overall structure of the study area, define patch typology and long-term monitoring schemes, and construct initial materials budgets for the

whole system. In addition, we have continued to collect new data and develop models to be incorporated into the CAP hierarchical patch dynamics model (HDPM); leveraged funding (to CAP Co-PIs J. Wu and D. Green) from the EPA to develop the model has strengthened this activity. The award (to CAP Information Manager, P. McCartney and several co-PIs) of a Biological Database and Informatics grant to develop new database tools has bolstered our efforts in data management and use of existing data as components of our research projects. Finally, our conviction that effective interdisciplinary science requires new approaches to graduate training and, indeed, retraining of ourselves led us to develop an IGERT program in urban ecology, which has been funded beginning in summer 2000.

Our approach to long-term monitoring will be 2-pronged: 1) an extensive, expansive, multi-site (200 point) "snapshot" survey of ecological and social variables, conducted once every 3-5 years; and 2) higher-resolution, detailed investigations in permanent plots and permanent aquatic monitoring sites. Several initial projects are complete and have evolved into elements of the core monitoring effort (urban water chemistry, primary production, organic matter storage and soil respiration, arthropod sampling). Using our experience from these initial projects, considerable effort was devoted to the design of the 200-point survey, which was implemented in spring 2000. Another initial project describing urban growth patterns evolved into key contributions from CAP scientists to a major study of the patterns and implications of rapid urban-suburban growth in Phoenix, conducted by ASU's Morrison Institute for the Brookings Institution. Ecology Explorers, our educational outreach program, continues to attract a strong following of teachers and students who directly participate in CAP LTER data acquisition and analysis (reported in Education and Public Outreach section). The following narrative highlights key areas of research but is not intended to summarize all projects active in 2000.

#### Survey 200: Interdisciplinary Core Long-Term Monitoring

The goal of the <u>Survey 200</u> project is to quantify basic ecological characteristics of the CAP LTER study area and monitor long-term ecological trends over time and space. The data may also be used in a cross-site comparison with a similar survey being planned for the Baltimore Ecosystem Study, including data on urban trees to parameterize the UFORE forest model being carried out by David Nowak of BES. Using a dual-density, randomized, tessellation-stratified sampling design, 206 sample sites were selected within the CAP LTER area (Figure 1). A grid of 4-km x 4-km cells was superimposed on the study site. Within the main urban core (defined by a 'beltway' comprising the major existing and proposed freeways) 1 sample site was randomly located within each grid cell; in largely undeveloped fringe areas outside this core, 1 sample site was randomly located within every third grid cell. Each GPS-located survey site consists of a 30m x 30m square plot centered on the randomized point. An initial pilot phase of sampling at 20 representative sites was undertaken in April/May 1999, during which the field protocols were tested and refined. The first full study was completed between mid-February and mid-May 2000 at 204 of the 206 designated sample sites and will be repeated every 3-5 years. The following variables were measured:

Basic plot characteristics Documentary photos Observable landscape practices Vegetation cover Soil cores (to 30 cm depth) Microbial activity Pollen Decomposition in litterbags and buried wood Arthropod diversity Human activities In addition, a bird species survey and a human-activity survey will be initiated at 40 of the 206 sites and carried out 4 times per year, as part of core monitoring efforts.

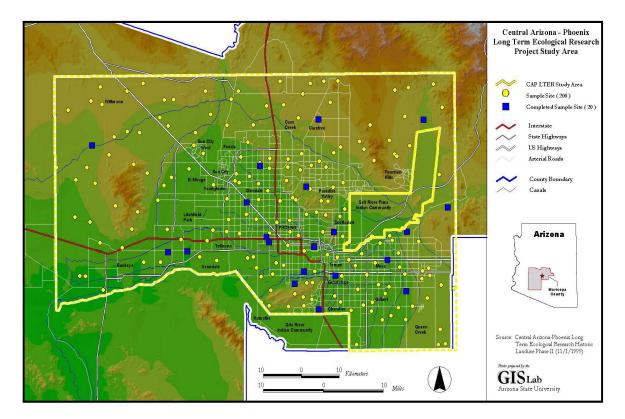


Figure 1. Map of the CAP LTER study area showing the 200 sites randomly selected for longterm monitoring of a range of ecological variables.

The resulting field data have been entered into the CAP LTER database; all the main plot features (e.g., position of main land-cover types, individual trees and shrubs, sample locations) are fully georeferenced. Laboratory analysis of soils, pollen, microbes and litter decomposition is ongoing. The data will soon be available for query and analysis by CAP researchers; data analysis and manuscripts reporting results of the survey are beginning.

## **Remote Sensing and Patch Typology**

The primary focus of the remote sensing team over the past year was constructing a <u>reference dataset</u> for accuracy assessment of Landsat Thematic Mapper (TM) data and production of land-cover classifications for the Phoenix metropolitan area. A pilot study of land-cover classification using TM data (completed early 1999) employed existing land-use data as the reference dataset. A number of assumptions about land-cover to land-use correlation were necessary to use the land-use data as a reference, which led to considerable ambiguity (and inaccuracy) in the classification results. Subsequent research activities therefore concentrated on 2 main areas: 1) constructing a land-cover reference dataset using digital orthophotos; and 2) developing and implementing an expert system for land-cover classification of TM data obtained during 1985, 1990, 1993, and 1998.

Expert systems incorporate remotely sensed information with other data sources in a classification or post-classification sorting mode using logical decision rules. Such systems have been used to classify land

cover in temperate urban centers, but to our knowledge this is the first such application of the method to a semiarid-arid urban center. Initial classification of the study area was performed using visible/nearinfrared band reflectance of 1998 Landsat TM data and SAVI (soil-adjusted vegetation index) values derived from the same dataset. Spatial texture was also calculated from the TM data and combined with ancillary datasets (land use, water rights, incorporated city boundaries, Native American reservation boundaries) in the expert system to perform post-classification sorting of the initial land-cover classification. Classification accuracy was assessed using a reference dataset of 981 randomly selected points for which land cover was determined using a 1999 orthophoto mosaic georeferenced to the TM data. The original TM data was also used in accuracy assessment to avoid introducing errors into the reference dataset for temporally sensitive classes (such as cultivated vegetation).

The expert system land-cover classification was used to generate 100 random validation points for each output class. A 3 x 3 moving window with a class majority rule was passed over the output classification to determine validation points. Validation pixels that fell within their own class training regions were removed from the reference dataset. Similarly, validation points that did not have pixel values equal to the class under inspection (an artifact of the pixel selection method) were discarded. This resulted in a range of 70-100 validation points for each output class. Additional land-cover data for the reference dataset was collected by field verification of the classified image. Additional research included investigation of hillslope soil development and transport processes using high-resolution thermal infrared remotely sensed data and laboratory emission spectroscopy.

All of these efforts have resulted in a much clearer picture of urban patch structure than was possible using land-use data alone. We have applied the classification to our survey 200 points to identify the patch type in which each point is located. We anticipate that this classification system will prove useful both to our modeling efforts and to future applications in remotely sensed arid land cities worldwide.

## Hierarchical Patch Dynamics Model (HPDM)

<u>HPDM</u> is composed of linked models at different spatial scales. At the local scale, patch models relate patch characteristics (e.g., size, shape, land cover, disturbance regime) to ecological and socioeconomic variables of interest. A family of ecosystem process models is being developed for different land-cover types. These models will provide information necessary not only for understanding fine-scale interactions between urbanization and ecology, but for constructing and parameterizing coarser-scale models. At the landscape level, we will build models for distinctive landscapes: natural vegetation dominated areas, suburban areas, and highly urbanized areas. These landscape models explicitly consider spatial heterogeneity and interactions among patches of different types. At the regional (CAP) scale, we are building a hierarchically structured, patch dynamic, spatially explicit simulation model (HPDM-CAP), which incorporates the interactions between landscape pattern and ecological and socioeconomic processes at different scales. To date we have completed the following components:

- the hierarchical patch dynamics modeling platform, programmed in C, on which land-use change models and ecosystem models will be linked;
- hierarchically structured land-use simulator for Phoenix;
- series of landscape pattern analyses at different scales and comparison of the historical pattern of land-use change between Phoenix and Las Vegas areas, done in collaboration with visiting scholars;
- cellular automaton/Markovian simulation model of land-use change for the CAP area (Jenerette and Wu in press);
- urban funnel model for human-ecosystem interactions; development of the concept and procedures for estimating a spatially explicit ecological footprint (Luck et al. in review);

Our objectives and scope for next year are to develop the patch ecosystem models, revise and refine the land-use change model, and link the 2 types of models. To achieve our long-term goals, the 3 tasks will have to be carried out interactively in a development-evaluation-development circle: 1) develop and evaluate a land-use change model for the Central Arizona – Phoenix area; 2) adapt and evaluate patch-level ecosystem process models appropriate for the CAP LTER project; 3) link patch ecosystem models with the land-use change model to construct a hierarchical patch dynamics model of Central Arizona – Phoenix (HPDM-CAP); and 4) evaluate HPDM-CAP.

## **Geosciences and Engineering**

Three main projects in Geosciences and Engineering were conducted in Years 1 and 2, supported by a 2-year Geosciences and Engineering Supplement: 1) quaternary geomorphology of the Phoenix Basin; 2) century-scale channel change in the Salt River; and 3) a pilot project on the Tempe Town Lake/Rio Salado. See Research Findings section below for brief updates on these projects. In addition, a geography graduate student is conducting a geomorphology dissertation project to determine what controls the presence of bedrock pediments in the greater Phoenix area and to develop and test a model that predicts the presence of bedrock pediments versus alluvial slopes.

## Land-Use Change

Data continue to be collected and assimilated during Phase 2 of the <u>historic land-use</u> project. This phase of the project is examining land use in square mile sections for sites from the 200-survey project (see above). Land use is being mapped for the cadastral section of each of the 200 study sites for the years 1934, 1949, 1961, 1970, 1980, 1990, and 1995.

An <u>urban fringe infrastructure</u> project is in its initial phases. Permissions have been obtained from the City of Phoenix to use water and sewer infrastructure information in the form of paper plats and electronic files, and water and sewer-line attributes at the urban fringe and throughout the city have been inventoried at the smallest geographically accurate unit available (quarter section) using paper plats and electronic files. Results are not yet available.

## **Primary Production and Organic Matter Dynamics**

Year 3 marked the transition to the long-term monitoring phase for our primary productivity research. The previous year's pilot phase highlighted the need to develop allometric relationships for plants in human-managed landscapes. A permanent long-term monitoring plot was installed to measure net primary productivity as affected by human activities and to obtain the measurements needed to establish allometric relationships. The long-term study site, located at the Desert Botanical Garden (a community partner), includes plots of different yardscape plantings receiving variable watering regimes. Long-term monitoring of urban water use also continues in residential sites established in the pilot phase. In the winter of 1999, meteorological transects assaying microclimate of residential areas were established. An analysis of the data showed that there is an urban heat island in the Phoenix area that can be partitioned into 7 concentric zones of 6-km width from the urban core to the urban fringe (see climate section in Research Findings section below). A socioeconomic study of human preferences of environment and landscape was completed in September 1999. The survey was distributed to 1800 residential homeowners in new communities at the Phoenix urban fringe; 53% responded.

#### **Populations**

Populations research is focused on 5 groups: vascular plants, mycorrhizal fungi, arthropods, birds, and insect pollinators. Thus, in 1998 we initiated pilot studies, taking advantage of existing datasets as well as the data-gathering potential of K-12 classes and the public (see Education and Public Outreach). Information generated from these pilot studies has fed into the core-monitoring program, and some studies have been redesigned to complement the core monitoring.

The <u>vascular plant</u> studies have 3 main goals: 1) to create a preliminary classification of desert plant communities; 2) to relate this classification to remotely sensed information; and 3) to coordinate this project with the education project so as to enlist schools in extending sampling efforts.

Since the last progress report (summer 1999), we have sampled 4 more patches, and sampled more extensively 3 of the 4 original patches. Woody species have now been surveyed in a total of 8 patches, using  $100\text{-m}^2$  quadrats arrayed along transects. Each transect samples a representative habitat type in a patch (e.g., south-facing slope). Summer herbs have now been sampled in a total of 6 patches; the other 2 patches had no significant summer herb growth. A lingering spring drought, resulting from La Nina, made it impossible to further sample spring herbs since 1998. Herbs have been sampled using the same protocol as for woody species, with the addition of 4 nested 1-m<sup>2</sup> plots within each 100-m<sup>2</sup> quadrat.

Soil samples collected from the 20 sites that were part of the Survey 200 pilot study were analyzed for components of <u>arbuscular mycorrhizal</u> diversity including species richness, composition and abundance. We found that very low spore abundance and species richness at most of the sampling sites, a result typical of arid ecosystems where most mycorrhizal species do not readily sporulate in soil. A greenhouse technique for promoting sporulation of the arbuscular mycorrhizal fungi from arid environments has been developed (Stutz and Morton 1996). Successive pot cultures revealed high species richness of arbuscular endomycorhizal fungi in arid ecosystems. Greenhouse pot cultures were set up with the soil collected from the 20 sites of the pilot survey project using this technique and will be further applied to samples from the full 200-point survey, to identify the arbuscular mycorrhizal fungi present in a wide variety of patch types.

The primary goal of the ongoing <u>arthropod project</u> is to establish long-term monitoring of populations and communities of arthropods (insects and arachnids) within the context of the patch-mosaic model. We are documenting the abundance and distribution of ground arthropods in 6 different forms of urban land use types (with 4 replicate sites each of: residential xeriscape, residential mesiscape, industrial/commercial property, agricultural field, urban desert-remnant parks, and desert parks on the urban fringe). We are pitfall trapping arthropods at each of our 24 study sites for 3 days once each month. The objective of this study is to characterize arthropod assemblages as functions of land use and land cover so as to be able to predict (and preserve) patterns of arthropod diversity with future urban development.

To better understand the <u>impact of urbanization on an insect/plant interaction</u>, we investigated causes of variation in population density between urban and natural desert sites in 3 species of bruchid beetles: *Mimosestes amicus, M. ulkei* and *Stator limbatus* (Coleoptera: Bruchidae) on the Blue Palo Verde, *Cercidium floridum* (Leguminoseae). Results to date are found in the Research Findings section below. An important part of our research is engaging students and teachers in collecting data through the Ecology Explorers program.

To assess the effects of urban horticulture on <u>insect pollinator community structure</u>, we compared the richness and abundance of pollinator (Hymenoptera: Apoidea, i.e., bees) communities in 2 seasons (September 1998 and April 1999) among 4 urban land-use types (xeriscaped residential yards, mesiscaped residential yards, urban desert-remnant parks, and natural desert parks on the urban fringe). The results of this study are in the Research Findings section below.

The goals of the <u>bird project</u> are to study changes in species diversity and population abundance and distribution over time and space as a result of urbanization. Between April 1998 and May 2000, birds were counted along 30 line transects in 4 key habitats: older residential neighborhoods (8 sites), younger residential neighborhoods (8 sites), desert remnants (6 sites) and golf course (6 sites). Each site contained a 1-km-long transect and was sampled 3 times per month. Birds were counted 40m to each side within a 30-minute time period. In addition to these core transects monitored by LTER staff, some transects were set up and monitored intermittently by volunteer birders from the community.

In August 2000 we changed the sampling method from line transects to point counts. In this method birds will be surveyed for 15 minutes at each point, 3 times in a season, 4 seasons per year. Locations

were also changed from original sites to 40 points randomly selected from the 200-Point Survey sites, augmented by 10 additional riparian habitat sites chosen for their ecological importance and accessibility. Our reasons for changing methods are that point counts are more frequently used in bird population studies than are transects, in which counting birds is especially difficult within a suburban landscape. The habitat also varies considerably over short distances in ways that affect the probability of detecting birds. Such heterogeneity causes problems in estimating the abundance of birds by the transect method, because one cannot accurately estimate the area being sampled. In the former protocol, most but not all the transects were linear, and all the residential neighborhood transects were in heterogeneous habitats. By using the point count method, all sites will be surveyed with an equal effort. The point-count protocol is also simpler to follow, making it easier for volunteers to participate in the project by setting up point counts in their neighborhoods. Students from K-12 schools participating in the Ecology Explorers program have also been using point counts to conduct censuses in their schoolyards. The new point count protocol will make it easier to compare and integrate data from these different sources. Counting birds will allow us to directly relate bird densities to other environmental variables being monitored.

A project focusing on <u>physiological responses of birds to urbanization</u> was initiated in July 2000. We survey birds by using traps and mist nets and bird traps, a method that while subjective (because not all bird species can be trapped), is useful to determine qualitative differences between habitats. Our goal is to compare the physiological condition of native and non-native birds in different habitats to understand the impact of habitat modification on birds at the individual level. So far we have trapped birds in residential and desert habitats. We mark captured birds with numbered metal bands from the US Fish & Wildlife Service (Permit #22640-A, under the supervision of Dr. Pierre Deviche) before releasing them. If continued over the long-term, this banding program will allow the monitoring of local populations. We are also measuring morphology, body mass, fat reserves, status of molt, as well as the age, sex and reproductive status of each bird (Pyle 1997). Blood samples are collected, which will be assayed for levels of reproductive and stress hormones. These data should help us develop a more comprehensive understanding of the mechanisms underlying the distribution and abundance of native and non-native bird species in different habitats.

#### **Transport and Retention of Materials**

This research area includes both aquatic and terrestrial elements of the urban landscape and has included projects at a range of scales, though much of our initial focus was on whole ecosystem characterization. Data have been analyzed and synthesized for some initial projects; several projects are completed (chemical and biological monitoring of urban lakes, a comprehensive nitrogen mass balance, and heavy metal analysis of lichens); a carbon balance project has begun. Long-term monitoring of surface water inputs and outputs of nutrients and major ions continues, as does dry and wet atmospheric deposition monitoring. We are interested in the transfer of materials from atmosphere to land to aquatic ecosystems and to groundwaters and, to that end, we have initiated sampling of storm events in collaboration with municipal and county agencies who are sampling floods and studies of aquatic nutrient cycling in a new urban watersheds project. Research findings are reported in the section below.

A <u>long-term water-monitoring</u> project (WMP) was established in February 1998 to measure the chemistry of surface waters upstream, downstream, and within the Phoenix metropolitan area. The WMP's primary objective is to facilitate construction of nutrient budgets for surface waters and to look for changes in retention or export over time. WMP sites were established at, or as close as practical to, 7 of the USGS's NAQWA program's river sites in the CAP study area, at which water chemistry was monitored by USGS from 1994-97. Water samples were taken monthly at 7 WMP sites during the first 14 months of the project. Monitoring of surface water chemistry continued over the past 12 months at 5 of these 7 sites: the 3 main perennial surface water inflows to the study area (Salt River, Verde River, Central Arizona Project Canal) and 2 sites on the outflow channel (91<sup>st</sup> Ave Waste Water Treatment Plant outfall & Gila River at Gillespie Dam). Two sites located along the flowpath from the 91<sup>st</sup> Ave to

Gillespie Dam sites were deleted from the regular monitoring program, after reviewing water chemistry data for the initial sampling period. Since July 1999, sampling has continued on a monthly basis at the main 'integrator' output site from the CAP ecosystem (Gila River at Gillespie Dam) and bi-monthly at the 91<sup>st</sup> Ave Waste Water Treatment plant outlet site where seasonal variation in chemistry is low. Upstream site sampling has been redesigned to occur 6 times per year at 3 sites. The objective of sampling at these sites is to capture high and low discharge periods in order to construct accurate flow-concentrations relationships to help with more accurate riverine flux calculations, rather than at regular intervals. An addition to the program has been the implementation of laboratory determinations of total dissolved solids and total volatile solids to the analytical protocol.

The main goals of the atmospheric deposition research at CAP LTER are to: 1) develop a monitoring network to quantify the spatial variations in rates of atmospheric deposition for major nutrients and ions across the study area; 2) determine the role of atmospheric deposition in urban biogeochemical cycling; and 3) understand how inputs of nutrients and other materials via atmospheric deposition affects the function of other ecosystem processes such as primary productivity of native desert and introduced urban plant species. Existing monitoring of atmospheric deposition in the region consists of a Clean Air Status and Trends network (CASTNet) site operated by NOAA (measuring dry deposition of nitrogen species and sulfate) at an undeveloped desert site 10 miles east of the city, along with 3 National Atmospheric Deposition Program sites (for wet deposition of major nutrients and ions) in other parts of Arizona. All these sites are in undeveloped areas, deliberately located away from any direct urban influence. Therefore, monitoring of deposition of major nutrients and ions was initiated by installing a network of wet-dry bucket collectors (Aerochem Metrics, Inc Model 301) at 8 sites, from the urban center to agricultural areas and undisturbed desert beyond the urban fringe, between July and October 1999. Collectors are co-located with Arizona Department of Environmental Quality (ADEQ) and Maricopa County Air Quality monitoring network sites, where concentrations of ozone, fine particulates (PM<sub>10</sub> and  $PM_{25}$ ) are monitored routinely (at sites 1-6), with additional monitoring of CO and NO<sub>x</sub> concentrations at a smaller subset of the sites.

Data from the wet-dry bucket network will be used to determine the degree of broad scale temporal and spatial variability in both wet and dry deposition across the study area. Although bucket collectors are considered adequate for collecting large particulate matter, they do not account for processes such as deposition by nitric acid, nor do they simulate real surface properties well. The magnitude of these effects can be evaluated by comparing dry bucket data with results obtained from the CASTNet site, where filter packs and inferential modeling are used to determine dry deposition of NO<sub>3</sub>, NH<sub>4</sub>, HNO<sub>3</sub> and SO<sub>4</sub> species. The CASTNet data, along with the wet/dry bucket data will be supplemented by more comprehensive and accurate measurement of dry deposition during future years at a smaller number of sites.

The <u>urban watersheds</u> project is intended to address the question: Where in the landscape is N (and other elements, especially C) retained? This question is best answered using a hierarchical, patch dynamics approach that incorporates both aquatic and terrestrial components of the landscape. Given the size and complexity of the study area, our initial focus on 1 or 2 smaller watersheds is warranted. In this research, we hope to integrate atmospheric deposition, stormwater runoff, retention basin processes, and aquatic biogeochemistry studies. To date, we have initiated or completed pilot projects on: 1) soil N cycling processes in retention basins; 2) nutrient limitation in a highly modified urban stream-pond system; 3) spatial variation in nutrient concentrations in urban waterways; and 4) sporadic sampling of floods (see "Disturbance" for further information on storm and flood sampling).

There are numerous small <u>urban lakes</u> artificially created to serve recreational, aesthetic, and floodcontrol purposes in Phoenix. Monitoring of the lakes has been infrequent and uncoordinated. Although individual lakeowner associations have conducted some level of lake monitoring over the years, little effort has been made to bring these datasets together or to systematically investigate the lakes chemically or biologically. The objective of the study was: 1) to determine how the chemistry, primary productivity, To achieve the objectives of this study, 6 urban lakes were selected to maximize variations in age (urbanization) and water source: Dawn Lake (Sun City), Dobson Ranch Lakes (Mesa), Fountain Hills Lake (Fountain Hills), Lakewood (Ahwatukee), Ocotillo Lake (Chandler), and Val Vista Lake (Mesa). Monthly water sampling was initiated in fall 1998 and completed in spring 2000. Monthly samples were examined for depth of visibility, pH, conductance, Dissolved Oxygen (DO), Dissolved Total Nitrogen (TDN), Dissolved Total Phosphorous (DTP), Dissolved Organic Carbon (DOC), Particulate C (PC), particulate N (PN), and Chlorophyll <u>a</u>. Bimonthly samples were examined for algal density and composition. The pollutants analyzed include Cu, Pb, Zn, Benzene, Toluene, Ethyl benzene, Xylene (BTEX), and Total Petroleum Hydrocarbons (TPHC).

A <u>heavy metal analysis of lichens</u> was conducted in 1998 and 1999 to determine whether trends in elemental deposition patterns in Maricopa County are evident both spatially and to a limited degree temporally (mid-1970s compared to 1998) based on an analysis of lichen *Xanthoparmelia* populations. The atmospheric trace metal depositions patterns in Maricopa County were assessed using a spatial grid of 28 field sites. Samples of *Xanthoparmelia* were collected in 1998, and ASU herbarium material (1972-76) was added for a limited number of stations to explore temporal trends. The material was cleaned, wet digested, and comprehensive elemental portfolios were compiled (Sr, Cr, Ni, Co, Cu, Zn, Ag, Cd, Sn, Sb, Ce, Pr, Nd, Eu, Gd, Tb, Sc, Dy, Ho, Er, Tm, Yb, Lu, Au, and Pb) via inductively coupled plasma mass spectrometry (ICP-MS). Results are summarized in the Findings section below.

## Disturbance

Flash flooding characterizes Southwestern desert ecosystems, and urban areas are not immune to this disturbance. A graduate dissertation on the history of flooding in this desert metropolis, supported by CAP LTER, will provide a historical context for research on the effects of this disturbance. A project using remote sensing to identify fire-flood interaction and hazards (funded by NASA) also provides context. We are primarily interested in how and to what extent materials are transported from urban patches to waterways during the intense, localized storms that characterize the region. During the past year, we have devoted effort to making contacts with the entities responsible for stormwater sampling, so that we are not duplicating effort. With data on stormwater chemistry across the city, we will be able to test our hypotheses about spatial variability in nutrient exports.

#### **Human-Environment Feedbacks**

Studies in this domain are increasing. In Year 1 we completed an economic value of open space (see 1998 progress report); in Years 2 and 3 we began studies in environmental risk assessment, social area analysis, urban labor markets, a Phoenix area social survey, and political institutions and water policy.

The <u>environmental risk study</u> aims to map the geographic and social distributions of environmental hazards, to learn how such hazards are understood by those who live with them, and to understand when and how people exposed to such hazards will organize and take action. More specifically, the research asks: 1) what is the spatial distribution of environmental hazards in the Phoenix MSA and how has it changed over time?; 2) what is the social distribution of environmental hazards, with particular attention to social class, ethnicity and age, and how has it changed over time?; 3) to what degree do people understand the hazards in their environment, and how do their views compare with expert judgments?; and 4) under what circumstances and in what ways do people take action about environmental hazards? What are the social characteristics of people who choose to act, and how do they do so? What sorts of scientific and technical evidence are used and to what effect?

Our main methods have been to use GIS to map point-source air releases of substances reported in the EPA's Toxic Release Inventory (TRI, available since 1986). EPA data report only the amount of air releases of various substances (in pounds), taking no account of their relative toxicity. The Environmental

Defense Fund has developed a weighting system that indicates the "toxic equivalency potential" of many listed substances, giving some measure of the relative toxicity of releases. We have merged these release data, at the census-tract level, with social variables available from the 1995 Special Census. For historical data, we are using the census and local industrial directories. Research findings are presented below.

The <u>social area analysis</u> will examine the relationship between socioeconomic status and vegetation patterns in the urban landscape at the neighborhood level. Sociologists in the 1950s developed a methodology for social area indicators to examine the spatial heterogeneity of socioeconomic and demographic characteristics. Scientists from BES recently applied it to Baltimore to assess links with vegetation patterns. Our study will provide both an analysis of the socioeconomic/vegetation relationship in Phoenix and a launching point for a cross-site project with BES. We have created indexes of socioeconomic status, ethnicity, and household type for the Phoenix MSA; calculated a composite social area index; mapped each of the 4 indexes by Census block-group (neighborhood); discussed a plan of action to coordinate vegetation data with socioeconomic data; and discussed a cross-site comparison of Phoenix and Baltimore using this methodology with BES scientists. The main research question to be addressed is: Do vegetation patterns differ with respect to socioeconomic status at the neighborhood level and, if so, how? Additionally, is this relationship the same when large-scale contexts differ; do the different socioeconomic and demographic structures of Phoenix and Baltimore result in different relationships of socioeconomic status to vegetation patterns?

The main objective of the <u>Phoenix area social survey</u> is to examine the reciprocal relationships, or the interplay, between the social and natural environments in an urban ecosystem. To understand this complex process, we will conduct a longitudinal social survey of residents in the Phoenix-Mesa MSA. The survey will measure the social ties of individuals to their communities, values and sentiments regarding communities, behaviors that affect the natural environment, and satisfaction with the area's quality of life. The community that people experience most intimately is the neighborhood. Our central research questions ask how neighborhood social ties, values, and behaviors are connected with one another in ways that reflect willingness to act socially and politically with respect to the environment, and how changing environmental conditions, in turn, affect quality of life.

A study on <u>gender and racial/ethnic inequality</u> examines the effects of relocation and restructuring on women's and minorities' employment levels, occupational segregation, wages, and the socioeconomic condition of urban neighborhoods. Economic restructuring is characterized as the shift in employment from manufacturing to services and the spatial migration of jobs out of central cities. The history of the US has been one of increasing standard of living, and economic restructuring benefits the country as a whole. However, social scientists argue that not all segments of society benefit equally from this economic transformation. There is little research that explicitly investigates the effects of changes in the location and types of employment opportunities on gender and racial/ethnic inequality in urban labor markets. Many argue that the geographic movement of jobs from central cities to the suburbs has increased inequality because new locations are inaccessible to city residents. Similarly, as the national industrial and occupational profile is reshuffled in favor of the service sector, it is thought that the economic standing of minorities and women may change with respect to one or more indicators of employment equity.

The <u>dynamic political institutions and water policy</u> project studies the relationship between institutional evolution and ecological policy outcomes. Phoenix and other Central Arizona cities have changed institutionally, and these changes have affected policy outcomes and thus the environmental fabric we have today. The specific focus of this study is on water policy in Central Arizona – Phoenix. Why do we have the water policy situation that we do? What changed institutionally across time that produced water policy changes? A major aim of CAP LTER is to provide unbiased information to policymakers. However, political and institutional circumstances affect the fate of sound recommendations based on scientific data, no matter how meritorious. Hence, it is in our (CAP LTER)

interest to understand the institutional setup in which policy decisions are made. Building on a study done in the context of Northern Nevada water policy in 1991-92, we studied the formation and breakup of a long-entrenched policy subsystem, which resulted in dramatic policy change on water issues in northern Nevada. Drawing on the qualitative methodology employed in the Nevada water policy study, in-depth interviews with various actors involved in Central Arizona water policy are being conducted. These actors include government policymakers, bureaucrats who run the water system, environmental and business interest groups, Native Americans, and agricultural interests. The interviews will provide context in which to place a quantitative test, which will be based on water usage rates to various users. Finally, we seek to measure the institutional scope of water policy decision-making and how it changes with population growth (i.e., greater proportion of water to urban, as opposed to agricultural, water uses).

#### **Information Management**

The Center for Environmental Studies, which houses CAP LTER, acquired approximately 1400 square feet of additional space in January 2000 to incorporate the CES Informatics Lab. The lab now has 12 lab workstations ranging from Pentium 200 to Pentium III 800. A new staff position of GIS technician was created and filled that will allow better integration of data management with the modeling team. Enhancements have begun that permit online query, re-projection, and download of GIS data, which was the centerpiece of a presentation at a workshop on Internet Mapping at the ASM 2000. Core catalog databases used for general project management and access to LTER datasets were maintained and improved. Support and management of databases for monitoring projects continued, and databases and entry applications were designed for several new LTER monitoring projects including the bird point survey, the bird physiology study, and the atmospheric deposition project. Online data entry pages were enhanced for the Ecology Explorers Web site, and new features allowing student downloads of data were added. An extensive database was designed for the Survey 200 project with integrated input from GPS and micro-meteorological data collectors. We continued our efforts to assist researchers in acquiring existing data relevant to CAP research. Data from LandisCorp, USGS, Maricopa County Tax Assessor, and various remote-sensing sources were acquired and converted to formats and/or projections compatible for use in LTER research. Posters from the January 2000 CAP LTER poster symposium were produced digitally using Adobe PDF as an intermediary print and archive format and are being added to our Web site.

Enhancements were made to integrate spatial search, visualization, and processing into the existing CAP Online Data Catalog. An application demonstrated in the DM-5 Workshop at the ASM meeting uses Internet map tools to present users with options to clip and/or reproject data before downloading. In connection with these changes, CAP has moved toward greater use of enterprise tools such as Spatial Database Engine and 3-tiered Web applications in its data management and delivery.

With LTER supplemental funding, we began developing a Z39.50 search access to biological collections databases at ASU. This search access will provide a common search interface to these different data sources, as well as integrated them into a larger search network developed by the University of Kansas Natural History Museum.

Our proposal to the NSF Biological Databases and Informatics program was fully funded in January 2000. The BDI project seeks to expand ASU's infrastructure for managing biological data by developing tools for acquiring, processing, and reporting metadata and then using them to build delivery solutions that interconnect the search, acquisition, and application process associated with using archived data. Three additional staff members were added to support this grant. Activities for the first year involved working with LTER metadata team and the NCEAS KDI project on metadata standards, establishment of a comprehensive taxonomic information database for ASU based on the ITIS model, and initial design specifications for the first of our application tools—an interactive wizard for creating metadata.

Data Lab activities are detailed in the Information Manager's report at http://caplter.asu.edu/data/ siteflash/CAPsitebyte00.htm.

## **III. RESEARCH FINDINGS**

Major early efforts in development of a conceptual basis for urban ecosystem research saw fruition during year 3. In collaboration with BES scientists (Grimm et al. 2000) and as a result of a NCEAS workshop (Collins et al. 2000), we have set out a framework for the study of urban ecosystems, including key questions and the thorny issue of dealing with humans, in all their complexity, as parts of ecosystems (rather than as external disturbances). This fundamental work has continued through the cross-site efforts of social and natural scientists to forge a new kind of research agenda for LTER sites (Redman 1999; ASM workshops in social-natural science integration; 1999 Tempe workshop on social-natural science integration; cross-site proposals; Biocomplexity incubation grant and many others).

Our efforts over the last 3 years continue to yield findings that have significantly developed our longterm core monitoring strategy and ultimately will contribute to the Hierarchical Patch Dynamic Model (HPDM). We report on project findings below, generally following the categories described in the Research Activities section above.

## Survey 200: Interdisciplinary Core Long-Term Monitoring

Preliminary findings from the pilot survey of 20 sites carried out in early summer 1999 indicated a number of interesting trends. For example, the percentage of non-native plant species in residential yards appears to be higher in the Phoenix metropolitan area than in temperate European cities. Shrub biomass per unit area in the desert exceeds that in residential yards, while tree biomass is higher in residential yards compared to desert sites. Soil extractable NO<sub>3</sub>-N varied by a factor of 500 in surface soils from the pilot plots, with highest concentration (up to 528.3 mg N kg<sup>-1</sup>) in sites close to the urban center (particularly at unvegetated sites close to busy roads), low to moderate concentrations ( $5 - 50 \text{ mg N kg}^{-1}$ ) in residential and agricultural sites and lowest concentrations ( $<10 \text{ mg N kg}^{-1}$ ) in outlying desert sites.

## **Remote Sensing and Patch Typology**

Overall classification accuracy obtained using the expert system was 85%. Individual class user's accuracy ranged from 73-99%, with the exception of the Disturbed (Commercial/Industrial) class (49%). The poor performance of this class is due to confusion with other classes stemming from the similarity of subpixel components at the scale of a TM pixel. In general, however, the classification results obtained for the Phoenix study area are comparable to previously published works. The expert system model was also used to generate land-cover classifications for TM data of the Phoenix metropolitan area acquired in 1985, 1990, and 1993. A major strength of the expert system approach is its flexibility with regard to data sources. The methodology developed for TM data will be used to classify Multispectral Scanner (MSS) data acquired in 1975 and 1980, as well as monitor future land-cover changes in the study area using Enhanced Thematic Mapper (ETM) and Advanced Spaceborne Emission and Reflectance Radiometer (ASTER) data. Collaborative research focusing on historical vegetation change in the metropolitan region is ongoing.

The collected image spectra were used to create bedrock and soil unit maps for 3 study areas. Relative depth of image spectral emission features was used as a proxy for dominant grain size within each pixel, and the ratio of parent to secondary minerals was used to assess degree of surficial soil development. Results of these analyses suggest that the degree of soil development across the 3 areas is similar, with surficial hillslope material dominantly composed of coarse (sand- to gravel-sized) particles. Localized regions of more highly developed soil material (detected using the proxies described above) may represent hillslope sediment storage reservoirs and suggest the study areas are transport-limited in the current climatic regime.

#### **Hierarchical Patch Dynamics Model (HPDM)**

Our research on pattern and scale analysis has generated much insight into the following questions in the context of CAP LTER: How does changing extent affect the results of different landscape metrics? How does changing grain size affect the results of different landscape metrics? How does changing the direction (or orientation) of analysis affect the results of different landscape metrics? How do the responses of landscape metrics to scale changes resemble or differ from each other across scales and across landscapes, and are these changes predictable? What does the scale-dependency of various landscape metrics entail and imply for landscape analysis? Detailed results are included in already published, or yet-to-be published papers by study participants.

Our newly developed hierarchical land-use change simulator seems to produce more reliable land-use projections than the one we developed earlier, which was a single-scale CA model. The new model also allows political and administrative boundaries to be incorporated as constraints in the model.

## **Geosciences and Engineering**

The <u>quaternary geomorphology study</u> continued to develop methods of processing cosmogenic radionuclide data for numeric age determinations. The method has required significant literature review and programming, but we are confident in the results and the potential impact of this analysis method. The <u>century-scale channel change</u> project was completed last year (1999 progress report). <u>Town Lake</u> measurements continue, and the mean water-table elevations below Tempe Town Lake have stayed close to pre-lake levels, but water table surface curvature has increased significantly, possibly indicating unanticipated groundwater flow directions.

#### **Primary Production and Organic Matter Dynamics**

Our data on urban landscaping practices and water use has practical applications for urban ecosystem management, as well as providing data for the long-term monitoring effort. Answers to several questions are being sought in this research: Is human land use a good predictor of annual net primary productivity of urban landscapes? How are variations in urban landscape microclimates related to urban land use, urban plant community structure, and landscape patch dynamics? At what spatial scales do landscape maintenance practices such as pruning affect within-patch vegetation density? Are the intensities and densities of spatial patterns of urban plant communities related to human preference? What is the spatial pattern of urban plant communities in relation to urban land-use typology? Do mechanistic linkages exist between socioeconomic factors, human landscape preferences, and the structure and composition of urban plant communities? What are the comparative relationships and linkages between above-ground and below-ground productivity in urban systems?

#### **Populations**

Analyses of <u>vascular plants</u> were performed by estimating species-area curves for spring and summer herbs and the woody species. We expected the logistic model would provide the best fit; however, power and exponential curves were more appropriate in most cases. These results indicate that the scale of environmental heterogeneity in these habitats is very small. This finding contrasts sharply with results from other biomes. Future analyses will include spatially explicit data on woody species within subsets of each study area. Maps of woody individuals will be used to generate species-area curves under a variety of sampling situations. Other analyses will include non-metric scaling ordination, nestedness analysis, and indicator species analysis.

In the coming year, more patches will be surveyed, and more spring and summer herbaceous data will be collected (rains permitting). A GIS database will be developed. We will explore how disturbance dynamics affect a patch's plant communities. Using aerial photography, we will examine how disturbance

has affected each patch over time. Assuming sufficient resolution, disturbance events should show up as reductions in plant cover for a particular year.

Although taxonomic richness of <u>arthropods</u> was comparable among land-use types, community composition differed, with certain taxa being uniquely associated with each form of land use (Figure 2). Three taxa (springtails, ants, and mites) were extremely widespread and abundant, accounting for over 92% of individuals captured. When these 3 taxa were excluded from analysis differences were revealed in arthropod community composition with urban land use. Trophic dynamics also varied with land use: predators, herbivores, and detritivores were most abundant in agricultural sites, while omnivores were equally abundant in all forms of land use (Figure 3). These community-level differences resulted from

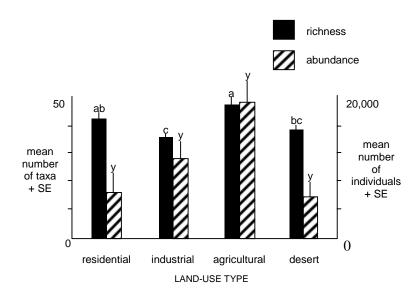
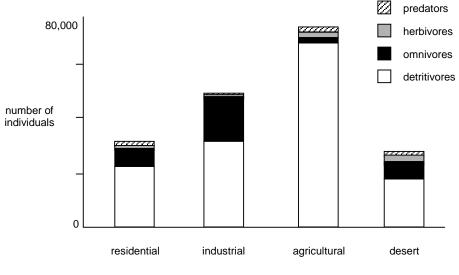


Figure 2. Mean (+SE) taxonomic richness (left Y-axis) and number of individuals (right Y-axis) by land-use type. Letters denote significant differences (Tukey's test,  $\alpha = 0.05$ ).



LAND-USE TYPE

Figure 3. Stacked bar diagram of trophic structure by land-use type.

taxon-specific responses to habitat structure, which varied with land use. Because arthropod community structure is affected by habitat structure and land use, and because arthropods play key roles in nutrient cycling, organic matter decomposition, pollination, and soil aeration, the spatial heterogeneity of arthropod communities in urban ecosystems therefore may affect ecosystem functioning.

Population densities of the 3 beetles studied in the impact of urbanization on insect/plant interaction project varied between urban and desert sites (Figure 4). Stator limbatus, which is highly polyphagous, had significantly higher densities in urban sites ( $F_{1,94} = 8.44$ , p < 0.005). *Mimosestes ulkei*, which feeds on seeds of only one native and one introduced species, had much higher densities in undisturbed desert sites  $(F_{1.94} = 23.00, p < 0.001)$ . Mimosestes amicus, which feeds on seeds of 5 native species, had higher egg densities in the urban sites. However, rearing studies indicated that adult emergence rates of M. amicus did not differ between urban and desert sites ( $F_{1,94} = 0.46$ , p = n.s). We hypothesized that differences in population densities could be explained by differences in preference for, and performance on, urban and desert pods. In a laboratory choice experiment, *Mimosestes amicus* had a preference for urban pods of Cercidium floridum (Oneway ANOVA  $F_{1,70} = 10.29$ , p < 0.002, Figure 5). In the field choice experiments there was a complex pattern of oviposition preference in *M. amicus*. There was a preference for urban pods, but preference was also influenced by the site where the experiment was carried out, the number of seeds per pod, and the length of the pods. Survival was strongly influenced by an interaction between source (urban or desert) and the location where the experiments were carried out. These data imply that the differences in the population densities of the bruchid beetles between desert and urban sites is due to both behavioral choices by the beetles and variation in host plant quality.

This year's (2000) survey indicated that water availability to the Palo Verde affects Mimosestes *amicus* oviposition preference and offspring performance. Egg numbers and survival rates to emergence were measured in 5 desert sites, and 5 sites in urban areas. Trees in the urban sites and wild sites differed significantly in their pod characteristics and beetle attack. Analysis showed that the most significant factor was water availability. Two of the desert sites were located near irrigation canals, and trees evidently obtained water from these sources. Trees in urban and desert areas that had access to water produced pods with significantly more seeds (Oneway ANOVA  $F_{1, 9} = 15.55$ , p < 0.004, Figure 6) and significantly greater mass (Oneway ANOVA  $F_{1,9} = 6.96$ , p < 0.03). Beetles on pods from trees that had been watered had significantly lower survival rates than those from unwatered desert sites (Oneway ANOVA  $F_{1,9} = 8.27$ , p < 0.021, Figure 7). The mean *M. amicus* survival rate in these larger pods from watered sites was 22.22% compared to the mean survival rate of 44.3% in the desert sites without water. The source of this unanticipated decrease in survival rate on watered trees is currently being investigated. These results indicate that watering induces changes to the trees that may be altering the relationship between oviposition preference and offspring performance. We would predict that females should prefer to oviposit where offspring survival would be highest. Counter to this prediction we have found that M. *amicus* females prefer larger urban pods, where larval survival is lower than on the smaller, wild pods. It may be that urban seedpods have been altered so that they represent a novel resource for which the beetles have not evolved an optimal response.

The attack and survival rate of *Mimosestes* beetles is important because there is a complex community that depends on these beetles. The most common seed predator, *Stator limbatus* can only enter the pod through exit holes left by *Mimosestes* (Mitchell 1977), so that all of the seeds in a multi-seeded pod become available with a single *Mimosestes* emergence. In addition, in extensive rearing studies we conducted this year, we have recorded 8 species of parasitoid wasps, 12 other insect species, and 11 species of spiders. The parasitoids attack the beetles, and the rest of the community presumably gains access to the pods through the beetle emergence holes. *Mimosestes* beetles may act as a keystone species and their presence may determine the structure of the whole community. Watering trees in urban environments may have effects that "cascade upwards" through several trophic levels, altering the entire community that depends on Palo Verde seed pods.

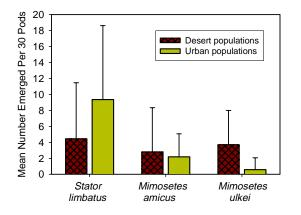


Figure 4. The mean number of 3 species of adult bruchid beetles that emerged from pods collected from 5 sites in the desert and 5 urban sites in the Phoenix metropolitan area.

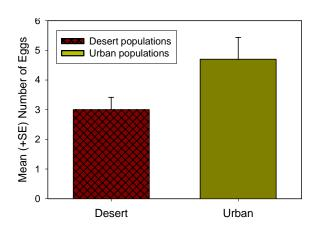


Figure 5. The mean number of eggs oviposited by *Mimosestes amicus* on pods collected from urban and desert sites in a choice experiment. Two pods from each sites were placed in an experimental area with a mated female, and the number of eggs were recorded after 48 hours.

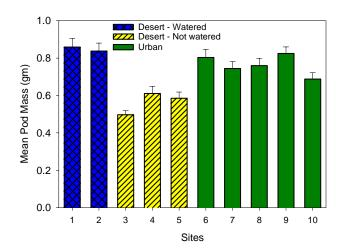


Figure 6. The mean mass of pods collected from Blue Palo Verde, *Cercidium floridum* from 10 sites in the Phoenix metropolitan area.

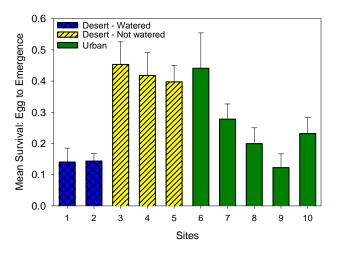


Figure 7. The mean proportion of eggs that produced adult *Mimosestes amicus*, from pods collected at 10 sites in the Phoenix metropolitan area.

In the <u>pollinator</u> study, both richness and abundance of bees were lower in residential areas than in desert areas, and desert areas on the fringe of the city possessed the highest diversity of all sites. Residential yards that used xeric landscaping were richer in bees than mesic (turf grass) yards. Although bee community structure was apparently unaffected by the number of local habitat features (native and exotic trees, shrubs, cacti, and herbaceous plants in addition to human-built structures), the types of habitat features do appear to influence the number and types of bees present in an area.

About 180 species of <u>birds</u> have been recorded on the transects, and we are analyzing seasonal trends and habitat associations from the 2-year dataset. The avifauna includes a number of non-native bird species (e.g., the Eurasian House Sparrow, the Great-Tailed Grackle) that specialize in urban habitats, or have become human commensals. At the same time, many native desert species (e.g., Cactus Wren, Abert's Towhee) also appear to be doing well in urban habitats. Other native species (e.g., Phainopepla, Black-Throated Sparrow), however, do not occur even in newer residential neighborhoods.

So far we have trapped birds in residential and desert habitats. Preliminary results suggest that species composition is fairly different between these 2 habitats. The data also suggest that while bird density is higher in the residential habitat, species diversity is higher in the desert. These findings are similar to the results of other studies on bird communities in suburban landscape (Emlen 1974; Beissinger and Osborne 1982), and also to the results from the CAP LTER arthropod species diversity project summarized by McIntyre et al. (in press).

## **Transport and Retention of Materials**

Results from the detailed <u>nitrogen mass balance</u> for the Central Arizona – Phoenix ecosystem show that N input to the ecosystem was 94.1 x  $10^6$  kg yr<sup>-1</sup>. Of this, humans deliberately import or mediate the fixation (alfalfa) of 49.0 x  $10^6$  kg N yr<sup>-1</sup>; combustion processes inadvertently added another 33.8 x  $10^6$  kg yr<sup>-1</sup>; fixation by desert plants, atmospheric deposition, and surface water input combined accounted for 12% of total N input. Total N output was 76.9 x  $10^6$  kg N yr<sup>-1</sup>, mostly as NO<sub>x</sub> from combustion processes and N<sub>2</sub>, N<sub>2</sub>0 and NO from denitrification. Riverine export was only 2.6 x  $10^6$  kg N yr<sup>-1</sup>, < 3% of N input. Computed accumulation of N was 17.2 x  $10^6$  kg yr<sup>-1</sup> (total input minus total output) or alternatively, 13.0 x  $10^6$  kg yr<sup>-1</sup> (summing individual accumulation fluxes). Key uncertainties include dry deposition of atmospheric N, soil processes, and denitrification rates. The N cycle of the CAP ecosystem is characterized by a dramatic (25-fold) elevation in N inputs compared to the surrounding desert, along with a significant increase in N accumulation. In contrast, N exports from the CAP ecosystem are elevated only 7-fold, because water management practices intended to conserve water also tend to promote N accumulation and volatilization, while reducing riverine N export.

An important hypothesis arising from the N mass balance is that N is accumulating in the subsurface. One reason that N may be accumulating, despite upward pumping of nitrate-contaminated groundwater, is that N is applied to crops in excess of N requirements. A large fraction of "excess" N, regardless of source, leaches to aquifers and contributes to N accumulation. Much of this N comes from the groundwater being used to irrigate crops. Excess N applied during irrigation is therefore leached back to aquifers, perpetuating N accumulation. In theory, if farmers were aware of the N supplied in irrigation water, they would compensate for N applied during irrigation by reducing fertilizer inputs. Our calculations show that this management effort alone would reverse the rate of accumulation from positive to negative.

We postulate that N recycling from groundwater is localized. Hence, a project has been initiated to examine the spatial patterns of N inputs from irrigation. The Salt River Project has provided data on groundwater nitrate levels, daily flows in canals and laterals, and water deliveries and irrigated acreage at 240 "gates" within their system. These data are being synthesized with the objective of making a map of irrigation N loading to cropland and urban areas. If areas of high nitrate loading can be identified, remote monitors could be installed in canals and laterals to measure nitrate in real time. These data and irrigation volume would give farmers real-time information on how much nitrate (lb N/inch water) they are adding

in irrigation water and allow them to safely reduce commercial fertilizer inputs. This would improve the quality of some crops (e.g., cotton), reduce fertilizer costs, and reduce nitrate accumulation in the groundwater.

A separate <u>groundwater nitrogen mass balance</u> project contributed to the overall nitrogren mass balance with the following specific findings:

- Historical nitrate concentration records from more than 50 desert-area wells show that the groundwater nitrate concentrations, in absence of man's impact, would be expected to be approximately 3 mg-N/l in the Salt River Project service area.
- About 52% of Salt River project product wells serving the Phoenix area have nitrate concentrations in excess of the 10 mg-N/l Maximum Contamination Level.
- Statistical analysis shows that groundwater nitrate concentrations under agricultural land-use areas are significantly higher than expected background levels. In contrast, there is no significant difference between groundwater nitrate concentrations beneath agricultural and urban land-use areas.
- Within agricultural land-use areas, the groundwater nitrate concentrations beneath dairies are greater than those beneath other agricultural land-use areas.
- A mass balance suggests that the downward fluxes of nitrate from fertilized agriculture, dairy wastes, septic tanks, and wastewater irrigation slightly exceed the removal rate of nitrate from the aquifers by groundwater pumping.
- Historical data show a current trend of increasing nitrate concentrations as urbanization of agricultural and desert lands continues.
- A strong correlation between the depth to groundwater and groundwater nitrate concentrations has been observed.

Results of <u>the long-term water monitoring</u> project show that concentrations of nutrients, salts, dissolved organic carbon and suspended solids are consistently and markedly higher (by a factor of 1.5 to over 800, depending on constituent) at the sites downstream of the urban area compared to the upstream sites (Table 1). The only exception to this trend is seen in the proportion that dissolved organic nitrogen (DON) comprises of the total N pool, which decreases on passage through the urban system. At the input sites upstream of the urban area DON constitutes 70-90% of the total N pool, but less than 25% of that pool downstream of the city. Concentrations of nutrient and dissolved organic carbon are almost all similar between the 2 years, with the exception of higher concentrations of potassium at the Gila River during the second sampling period, higher concentrations of sodium at the Salt River during the second period, and lower concentrations of DOC at the Verde River the second sampling period. These differences are probably related to flow-related differences (i.e. lack of high-flow events) in the second year as compared to the first. Table 1 presents WMP data for the latest 11-month sampling period (July 1999-May 2000) at 2 main input sites and the output integrator site downstream of the CAP urban ecosystem. The table includes average concentrations and associated standard errors (in parentheses) of several important chemical constituents.

Annual wet and dry deposition of NO<sub>3</sub>-N, NH<sub>4</sub>-N and DOC (in kg ha<sup>-1</sup> yr<sup>-1</sup>) for the 4 sites at which <u>atmospheric deposition</u> monitoring has been ongoing for 12 months since late June 1999 are shown in Table 2. Preliminary data show that NO<sub>3</sub>-N and NH<sub>4</sub>-N deposition are typically of a similar order of magnitude (when wet and dry deposition are combined) and that together account for inputs of between 0.56 and 6.29 kg inorganic N ha<sup>-1</sup> yr<sup>-1</sup>. Moreover such inputs are around 3 times higher in the urban core than in outlying desert, although this pattern can obviously be significantly affected by the occurrence of 1 or 2 localized heavy rainfall events, as evidenced by the high annual wet NH<sub>4</sub>-N deposition estimate for site 7. Atmospheric deposition of DOC is significantly higher than for inorganic N, ranging from 5.56 to 11.64 kg ha<sup>-1</sup> yr<sup>-1</sup>; inputs of both wet and dry fall increase steadily from outlying desert to urban core sites.

Table 1. WMP data for the latest 11-month sampling period (July 1999-May 2000) at 2 main input sites and the output integrator site downstream of the CAP urban ecosystem.

| CHEMICAL<br>CONSTITUENT | INPU          | T SITES       | OUTPUT SITE                  |  |
|-------------------------|---------------|---------------|------------------------------|--|
|                         | Salt River    | Verde River   | Gila River, Gillespie<br>Dam |  |
| Nitrate-N (mg/L)        | 0.006 (0.002) | 0.037 (0.029) | 7.870 (0.316)                |  |
| millale-in (mg/L)       | n= 5          | n= 4          | n= 11                        |  |
| Ammonium-N (mg/L)       | 0.012 (0.001) | 0.011 (0.004) | 0.370 (0.068)                |  |
| Animonium-N (mg/L)      | n= 3          | n= 4          | n= 11                        |  |
| Phosphate-P (mg/L)      | 0.019 (0.003) | 0.010 (0.004) | 1.031 (0.149)                |  |
| Filosphale-F (IIIg/L)   | n= 4          | n= 4          | n= 11                        |  |
| Dissolved Organic       | 2.8 (0.2)     | 2.0 (0.1)     | 4.9 (0.1)                    |  |
| Carbon (mg/L)           | n= 5          | n= 4          | n= 10                        |  |
| Potassium (mg/L)        | 5.48 (0.2)    | 2.89 (0.2)    | 13.2 (0.4)                   |  |
| Foldssium (mg/L)        | n= 5          | n= 3          | n= 10                        |  |
| Sodium (mg/L)           | 194.3 (1.8)   | 35.0 (1.12)   | 624.6 (27.1)                 |  |
| Socium (mg/L)           | n= 5          | n= 3          | n= 9                         |  |
| Conductivity (uS)       | 1205 (34)     | 517 (23)      | 3726 (285)                   |  |
|                         | n= 5          | n= 4          | n= 8                         |  |
| Total Dissolved Solids  | 590 (7.5)     | 252 (7.6)     | 1671 (96)                    |  |
| (mg/L)                  | n= 5          | n= 4          | n= 5                         |  |

Table 2. Annual wet and dry deposition (in kg ha<sup>-1</sup> yr<sup>-1</sup>) for NO<sub>3</sub>-N, NH<sub>4</sub>-N and DOC for 4 sites along a gradient from the urban core to outlying desert, over a 12-month period starting in late June 1999.

|                           | NC   | D3-N | NH   | 4-N  | D    | OC   |
|---------------------------|------|------|------|------|------|------|
| SITES                     | Wet  | Dry  | Wet  | Dry  | Wet  | Dry  |
| 3 urban core              | 0.42 | 1.03 | 1.67 | 0.34 | 4.63 | 7.01 |
| 6 mid urban               | 0.81 | 1.19 | 1.54 | 0.53 | 4.32 | 4.37 |
| 7 desert fringe (to E)    | 1.31 | 0.60 | 6.07 | 0.22 | 3.76 | 3.34 |
| 8 outlying desert (to NE) | 0.48 | 0.41 | 0.46 | 0.10 | 3.72 | 1.84 |

Table 3. Wet and dry deposition rates of NO<sub>3</sub>-N (in mg m<sup>-2</sup> d<sup>-1</sup>) for all 8 monitoring sites between mid Oct 1999 and late June 2000.

| SITE (see location map) | Wet NO <sub>3</sub> -N<br>(mg m <sup>-2</sup> d <sup>-1</sup> ) | Dry NO <sub>3</sub> -N<br>(mg m <sup>-2</sup> d <sup>-1</sup> ) | Dry NO <sub>3</sub> -N deposition<br>as % of total |
|-------------------------|---|---|--|
| 1 Palo Verde            | 0.079   | 0.164   | 67   |
| 2 Duncan Family Farms   | 0.014   | 0.236   | 94   |
| 3 Phoenix Supersite     | 0.281   | 0.251   | 47   |
| 4 Sunny Slopes          | 0.171   | 0.202   | 54   |
| 5 Chandler W T Plant    | 0.106   | 0.245   | 70   |
| 6 Brooks Road           | 0.008   | 0.273   | 97   |
| 7 Lost Dutchman         | 0.090   | 0.158   | 64   |
| 8 Sycamore Creek        | 0.016   | 0.112   | 88   |

Monthly wet and dry deposition rates for NO<sub>3</sub>-N for the complete suite of 8 sites operational since mid October 1999 are shown in Table 3. These data confirm the pattern of higher NO<sub>3</sub>-N deposition rates at the urban sites compared to the outlying desert and agricultural locations. Dry NO<sub>3</sub>-N deposition is obviously an important component of atmospheric inputs in this arid-urban system, comprising 47-97% of wet-dry NO<sub>3</sub>-N inputs combined. More precise measurement of fine particulate NO<sub>3</sub>-N, NH<sub>4</sub>-N, and HNO<sub>3</sub> deposition planned for future studies can be expected to significantly increase overall rates of N-deposition to the system.

The mostly poorly constrained terms of the mass balance that could account for the apparent retention of N in the CAP LTER ecosystem (discussed above) are denitrification, accumulation in the vadose zone and soils, and fate of combustion-derived NOx. These processes can be considered at the scale of the whole ecosystem or region, as discussed above, but may vary considerable among and within individual urban watersheds, given the high degree of spatial heterogeneity in urban landscapes. Our <u>urban watersheds project</u> aims to explore potential localized sinks in the urban landscape as well as consequences of increased loading to aquatic ecosystems. Initial measurements in neighborhood retention basins show a high potential for denitrification in these soils. Very preliminary findings from our nutrient limitation experiments in an urban stream are that phosphorus is limiting to algal production, in marked contrast to the situation for most regional streams (Grimm and Fisher 1986). These experimental results confirm predictions from sampling of waters that indicate a high N:P ratio in urban streams.

<u>Urban lake</u> chemistry, especially specific conductance and nutrients, and biology (algal biomass and species composition) differs appreciably among the lakes and appears to relate primarily to water source. Priority pollutants were typically not detectable in lake waters.

The lakes with effluent source waters exhibited greater annual primary production than lakes fed by surface or canal waters and ground water or well lakes. This elevated primary production, as indicated by Chl <u>a</u>, was manifested in many other water parameters characteristic of effluent lakes but not well and canal lakes. For example: high/but less annually variable pH, high/more annually variable DO, high/more annually variable PN, high/more annually variable PC, high/more annually variable SRP, higher DOC, and low/less annually variable water clarity. The primary production of effluent lakes was not limited by phosphorus concentration, in contrast to well and canal lakes, which were limited by phosphorus concentration.

The well and canal lakes were not distinguishable by their Chl <u>a</u>, pH, DO, PN, PC, TP, SRP, DOC, and water clarity values but were characteristically different than the effluent lakes. The designations well, canal, and effluent were not adequate to characterize the water quality of all lakes. The effluent lakes, for example, differed considerably in TN and DOC. The effluent lakes of this study were hyperutrophic; however, while canal and well lakes were mesotrophic or eutrophic. Regardless of water source type, the lakes had similar numbers of phytoplankton genera (<u>ca</u>. 30). No genera were found in only lakes of a particular water type, and few were limited to a particular lake. Divisional phytoplankton succession appeared to be unique in each of the lakes. Exceptions to this were the presence of diatom blooms during the winter in effluent lakes and cyanobacterial pulses in all lakes during the summer.

The <u>heavy metal lichen analysis</u> indicated distinct spatial and temporal patterns. Highly urbanized regions in Phoenix and copper mining and smelting regions had greater concentrations of zinc, copper, lead, and cadmium. Other elemental concentrations in Maricopa County were generally comparable to those reported for relatively unpolluted areas. Lead levels have fallen over the last 30 years by 71%, but Zn concentrations for some regions have increased by as much as 246%. The elemental fallout pattern was mapped for Zn, Cd, Co, Cr, Ni, Pb, Sb, and Cu, and the subsequent spatial analysis identified agriculture, mining, industrial activities, rock substrate and traffic as the major elemental sources in Maricopa County. These conclusions were supported by both cluster analysis and principal component analysis. In both analyses 3 major factors were identified that, depending on regional aerosol fractionation, explained most of the variation in elemental signature: 1) geologically derived material; 2) a highly homogenous Co, Cr, Ni, and Sc component; and 3) anthropogenic emissions. Regional impacts from long-range transport dynamics were perhaps possible but highly debatable. The study has also shown that the traditional gradient approach is an unsatisfactory conceptual framework to explain the complex atmospheric fallout patterns in Maricopa County.

#### **Human-Environment Feedbacks**

The environmental risk study has shown that in the Phoenix area, the presence of a TRI facility and the volume of emissions are strongly associated with measures of socioeconomic status and ethnicity at

both the census tract and block levels. When the volume of emissions is weighted by a measure of their toxicity, however, the relationship becomes negligible. New forms of industry, such as computer chip manufacturers, which are often located in middle-class neighborhoods, are bringing toxic emissions to new areas and new populations, altering traditional patterns of environmental equity. Across the full areas of sites that might emit airborne hazards, including CERCLIS (or "Superfund") sites, Large-Quantity Generators, Toxic Release Inventory (TRI) facilities, and Transfer, Storage and Disposal Facilities (TSDFs), there are substantial and significant relationships between the siting of such a facility within a census tract and the socioeconomic characteristics of that tract. As predicted, tracts that contain such facilities have with lower median household income and higher fractions of minority population. For counties of the Southwest border states, which include California, Arizona, New Mexico, and Texas, the volume of industrially generated toxic emissions is correlated with the ethnicity, earnings, and age distribution. Counties with such facilities tend to have lower incomes, higher proportions of ethnic minorities, higher fractions of young children (< 6) and higher fractions of seniors (65 and over).

The <u>labor market dynamics</u> analysis indicates that the largest occupational category in the Phoenix metropolitan area is office and clerical workers followed by professionals. Office and clerical jobs comprise the largest category of employment for women across all races, with women disproportionately employed in the service sector. Men's employment is more heterogeneous with respect to industry, with manufacturing and services the dominant sectors. Men's occupations are much more heterogeneous by race. For white men, professional occupations make up the largest job category, followed by officials and managers; for Hispanic men, the largest category is semi-skilled operatives and unskilled laborers; for Asian men, they are professional and semi-skilled operatives, Black men semi-skilled operatives and service; and for Native American men, semi-skilled operatives followed by skilled craftsmen. There are 224 high technology firms in the Phoenix metro area; of these, 116 are manufacturing. The map (available upon request) of large-firm density shows that companies cluster in the East Valley.

Results from the first part of the <u>social area analysis</u> show that in many Phoenix neighborhoods, the percentage of non-white residents and the percentage of foreign-born residents do not follow a similar pattern (i.e., many non-white, few foreign-born or vice versa). As a result, the ethnicity index must be altered for the Phoenix study. The ethnicity index may not be comparable between Phoenix and Baltimore. Neighborhoods with a high percentage of non-whites are concentrated in South Phoenix, the Native American Reservations, and along Grand Avenue (also the location of many of Phoenix's toxic waste release sites). Neighborhoods of low socioeconomic status are spread throughout the Valley, but a high correlation exists between non-white and poor neighborhoods. The household index, a proxy measure for owner-occupied families headed by a married couple, is the most spatially heterogeneous of the 3 indicators. There is a correlation between non-white and poorer neighborhoods that score low on the household index, indicating a compounding of social distress in particular areas of Phoenix.

Work on <u>urban climate</u> thus far this year has resulted in a number of findings: 1) Time trends of urban effects in Baltimore and Phoenix are controlled by population growth rates in a non-linear manner with time (Brazel et al 2000); 2) Analysis of weather station data must be accompanied by land-cover and land-use analysis to unravel the local effects, after careful station history inspection to eliminate extremely local effects due to instruments, heights, changes in immediate surface, observation times for max/min temperatures, etc. (Brazel and Heisler 2000); 3) The urban fringe environment of the metropolitan area defines a boundary of well-defined discontinuity in microclimate (Brazel et al. 1999); 4) Remote sensing, using images from 1985-present, shows the dramatic land-cover alterations in the southeast Valley over time and follows closely the housing wave phenomenon (. Heating, as indicated by looking at the thermal band, is substantial (exceeding in May from 1985 to present some 10°C) along the developing and migrating urban fringe. A weather station "overrun" by the housing wave, development, and land-cover change during just the last 10 years experienced a May monthly mean temperature shift of some 2°C (more than predicted for CO<sub>2</sub> climate change in 50 years!; Brazel et al. 1999); 5) What is classified as "rural" determines the magnitude of what we measure as a heat island phenomenon in

Phoenix, and this makes a difference in comparing Phoenix with other places (i.e., is rural desert or farmland?). The magnitude of the heat island (using the minimum temperatures between cities and rural areas) is different by  $2^{\circ}$ C in May depending on whether it is desert (cooler at night) or agricultural landscape (not as cool at night). The concept of thermal admittance (or hysteresis – lag) tends to explain this rural response difference relative to urban places at night. During the day, there is an oasis effect evident in the city (city actually cooler than rural desert); 6) Transects along the urban fringe from Tempe to Queen Creek illustrate the abrupt climate boundary from development to agriculture and desert lands in temperature and humidity. These differences are maximized when the wind regime shifts from east to west in the late morning and after sundown in the mid-evening hours; 7) Solar radiation receipt in and out of the metro area responds to the pollution dome over the city and attains values of 15% less solar receipt in the city (Tomalty and Brazel 2000); and 8) UV-B radiation transects correlate with the total incoming solar radiation variations with an r<sup>2</sup> value of 0.7.

#### **Literature Cited**

- Beissinger, S. R., and D. R. Osborne. 1982. Effects of urbanization on avian community organization. *Condor* 84:75-83.
- Brazel, A. J., A. Anderson, and N. Selover. 1999. Microclimate and housing waves along the urban fringe, In *Proceedings Biometeorology and Urban Climatology at the Turn of the Millennium*, Int. Congress of Biometeorology & Int. Conference on Urban Climatology, 8-12 Nov. Sydney, AU (Preprint Paper on CD ROM).
- Brazel, A.J. and G. Heisler. 2000. Some considirations in using climate data from existing weather stations or installing stations for research in Baltimore and Phoenix Urban LTER sites. In *Proceedings on Urban Environments*, Conference of the AMS, Davis, CA.
- Brazel, A. J., N. Selover, R. Vose, and G. Heisler. 2000. The tale of two climates: Baltimore and Phoenix urban LTER sites. *Climate Research* 15(2):123-135.
- Collins, J. P., A. P. Kinzig, N. B. Grimm, W. F. Fagan, D. Hope, J. Wu, and E. T. Borer. 2000. A new urban ecology. *American Scientist* 88:416-425.
- Emlen, J. T. 1974. An urban bird community in Tucson, Arizona: derivation, structure, and regulation. *Condor* 76:184-197.
- Grimm, N. B., J. M. Grove, C. L. Redman, and S. T. A. Pickett. 2000. Integrated approaches to long-term studies of urban ecological systems. *BioScience* 70:571-584.
- Grimm, N. B., and S. G. Fisher. 1986. Nitrogen limitation potential of Arizona streams and rivers. Journal of the Arizona-Nevada Academy of Science 21:31-43.
- Jenerette, G. D., and J. Wu. In press. Analysis and simulation of land use change in the central Arizona– Phoenix region. *Landscape Ecology*.
- McIntyre, N. E., J. Rango, W. F. Fagan, and S. H. Faeth. In press. Ground arthropod community structure in a heterogeneous urban environment. *Landscape and Urban Planning*.
- Mitchell, R. 1977. Bruchid beetles and seed packaging by Palo Verde. *Ecology* 58:644-651.
- Pyle, P. 1997. Identification Guide to North American Birds. Part 1. Slate Creek Press, Bolinas, California.
- Redman, C. L. 1999. Human dimensions of ecosystem studies. *Ecosystems* 2:296-298.
- Stefanov, W.L. (2000. 1985, 1990, 1993, 1998 Land cover maps of the Phoenix, Arizona metropolitan area, Geological Remote Sensing Laboratory, Department of Geological Sciences, Arizona State University, Tempe, Arizona, 4 plates, scale 1:115,200.
- Stefanov, W. L., Ramsey, M.S., and Christensen, P. R. 2000. Monitoring urban land cover change: An expert system approach to land cover classification of the Phoenix metropolitan area. Ecological Society of America 2000 Annual Meeting Abstracts, pp. 387-388.

- Stefanov, W. L. and Christensen, P. R. 1999. Comparative analysis of soil development on semiarid hillslopes using linear deconvolution of Thermal Infrared Multispectral Scanner (TIMS) data, American Geophysical Union Eos Transactions 80, No. 46, p. 442.
- Stutz, J. C. and J. B. Morton. 1996. Successive pot cultures reveal high species richness of arbuscular endomycorrhizal fungi in arid ecosystems. *Can. J. Bot.* 74:1883-1889.
- Tomalty, R. and A. J. Brazel. 2000. Urban influences on solar radiation in CAPLTER. In *Proceedings on Urban Environments*, Conference of the AMS, Davis, CA.

#### **IV. RESEARCH TRAINING AND DEVELOPMENT**

The CAP LTER project enhances the research and teaching skills of its participants, including undergraduate students, graduate students, postdoctoral students, faculty members, K-12 teachers and students, and high-school student interns.

The project has supported 9 NSF-funded REU students who gained research training via summer projects integral to CAP LTER. REU students have worked with faculty members, postdoctoral associates, and senior graduate students. Other undergraduate students have benefited by participating in data collection for the ground arthropod study, collections and curation activities, and courses that relate to the CAP LTER. About 14 graduate students serve as research associates each year and are trained in field-investigation techniques, data analysis, scientific writing, oral presentation, interdisciplinary interaction, GIS, and remote sensing. Students also receive exposure to the interactions of government agencies and the effects of large public works projects on public attitudes. Faculty members in geography, geological sciences, biology, and civil and environmental engineering have delivered additional training through graduate courses designed around CAP LTER activities. In many instances graduate students are full colleagues in the research activities, taking part in the framing, analysis, interpretation, presentation, and writing of results.

Since the inception of the CAP LTER project, 11 postdoctoral associates have taken leadership roles in research and outreach activities. The project currently supports 7 postdocs, 4 of them full-time. They interact with each other, participate in planning meetings with the co-project directors and project managers, work with faculty member participants and team leaders, collaborate with graduate students, and organize and coordinate the winter poster symposium and summer summit gatherings. They are integral to the research and field experience of CAP LTER and receive training in interdisciplinary collaboration, graduate student supervision, data analysis, and presentation techniques.

Monthly All Scientists Council meetings provide opportunities for cross-disciplinary fertilization and information exchange through science- and results-based presentations. Attendance ranges from 40-80 people per meeting and includes faculty members, postdoctoral associates, graduate students, and community partners. Monthly Remote Sensing Working Group meetings are held to foster collaboration between CAP LTER scientists doing research involving remote sensing via discussion of ongoing and planned work, proposal generation, and workshops. Attendance ranges from 3-10 people per meeting and includes faculty members, staff, postdoctoral associates, and graduate students. Lastly, graduate students meet monthly at research-focused gatherings designed to facilitate interdisciplinary cross-fertilization.

The Schoolyard LTER supplement has created special opportunities for K-12 teachers to work alongside LTER researchers in summer internships on several monitoring projects. In turn, the teachers have engaged their students in ongoing research and enhanced their ability to communicate science (See Education and Outreach section). Each year, high-school students are mentored as part of the Southwest Center for Education and the Natural Environment's K-12 project, with day-to-day supervision provided by a graduate research associate. These high-school students participated in lab and field research activities and presented their findings to their classmates in poster format.

## **V. EDUCATIONAL AND OUTREACH ACTIVITIES**

Environmental education and outreach activities are woven throughout the CAP LTER, as we engage an active cadre of community partners in our research and education efforts. In addition, we encourage ASU faculty members to draw upon CAP LTER resources and incorporate urban ecological issues and data into their classrooms. We reach out to the K-12 community through Ecology Explorers, a program that aims to:

- develop and implement a schoolyard ecology program where students collect data similar to CAP LTER data, enter results into our database, share data with other schools, and develop hypotheses and experiments to explain their findings;
- improve science literacy by exposing students and teachers to real research conducted by University-level scientists;
- enhance teachers' capabilities to design lessons and activities that use scientific inquiry and encourage interest in science;
- provide access to and promote the use of CAP LTER-generated materials and information;
- and encourage collaboration between CAP LTER researchers and the K-12 community

From the initial collaboration sparked with 12 schools in 1998, Ecology Explorers has expanded to include 31 schools and 42 teachers in 14 school districts. We have developed popular summer workshops and internships have engaged numerous teachers in our schoolyard sampling protocols.

In 1998, we offered a 3-day workshop for teachers interested in birds, plants, and bruchid beetles (plant/insect interaction) and a 1-month internship with the ground arthropod research team. The protocols developed during these summer programs with teachers became the basis for the Ecology Explorer Web site that was developed during the 1998-1999 academic year. A database has been constructed for teachers and students to enter collected data on the Web (http://caplter.asu.edu/explorers). In 1999, we built upon the previous summer's experiences and offered 5 internships (bruchid beetle/Palo Verde study, ground arthropod survey, plant diversity survey, bird survey, and biogeochemistry study) with an initial 2-day workshop. The internships, which lasted from 1 week to 1 month, depending on the project, allowed teachers to participate in a research project and learn to collect and analyze data. The 2day workshop given before the internships offered a brief overview of CAP LTER, a hands-on inquiry based lesson, and an introduction to data analysis and the Ecology Explorers Web site. The education liaisons worked with each of the teachers to help integrate the science project into their classroom. Follow-up with the teachers included bi-annual dinner meetings, as well as individual visits to classrooms by CAP LTER personnel. Additions to the Ecology Explorer Web site made during the 1999-2000 academic year included refinement of the data-entry feature and creation of a data retrieval feature and the addition of a "Kid's Newsletter." We also encouraged students to participate in the annual CAP LTER poster session and other ASU events.

This summer's program included 17 teachers (7 from schools new to our program and 4 from school districts new to our program) and 15 CAP LTER participants. We retained the workshop/internship model from the 1999 summer programs with a few additions. These additions included a new internship on water relations in plants and a revised internship on biogeochemistry in the schoolyard. We continued to offer internships on the bruchid beetle/Palo Verde study, ground arthropod survey, plant diversity survey and the bird survey. This year we also included 5 "mentor teachers" in the summer program to share their experiences with the Ecology Explorers program. The new teachers met with our education liaisons and the mentor teachers to develop lesson plans and curriculum. We anticipate further changes to the Web site during the 2000-2001 academic based on discussions with current and new Ecology Explorer teachers.

Through teacher evaluations and discussions, teachers have reported they had a better understanding of ecological research; students' enthusiasm for the project exceeded expectations; students felt projects were important because of the ASU connection and were willing to put in extra effort to carry out the projects; more parents were involved than anticipated; and workshops/internships were valuable and

enhanced their ability to teach science. Teachers have also reported that students' math abilities improved as a result of participating in Ecology Explorers and that participating in poster presentations enhanced communication skills. Although the program has always been aligned with the Arizona State Science Standards, this past year we have been working to align with other Arizona State Standards such as math, English, and social studies.

Our education liaisons also work closely with the Southwest Center for Education and the Natural Environment (SCENE) to implement other environmental education programs. Specifically, we conducted one workshop on using science inquiry in the outdoor classroom and one on mapping the schoolyard. Many teachers in SCENE's Native Habitat Project use sampling protocols to monitor changes in schoolyard ecology as native habitats are developed at schools. We also conducted 2 science inquiry workshops for teachers on the Gila River Indian Reservation. Contacts have been made with many members of the environmental education community, and joint programs are being developed. For example, a group of high school students sampled plant diversity at Usery Mountain Park. We also worked extensively with the Phoenix Zoo to develop a focused field trip relating to the bird survey.

Outreach activities and services to the K-12 community and beyond have become an integral part of many CAP LTER projects. The bird survey project in particular has generated many presentations to school and community groups. The bird survey project, the ground arthropod project and the bruchid beetle project were featured in recent articles in *Chain Reaction*, a magazine produced by ASU for the K-12 community.

At the university level, elements of the work from the remote sensing and patch typology team have been incorporated into Department of Geological Sciences classes. Class exercises and field trips in remote sensing, advanced remote sensing, and applied remote sensing have used the both the TM dataset and the Maricopa County land-cover classification. Current work was presented to the Arizona Geographic Alliance (faculty members from the Geography Department who reach out to K-12 teachers), and a workshop was presented in the summers of 1999 and 2000. A graduate seminar on "Risk Perception" was taught that involved all members of the environmental risk group—faculty and students—and attracted outside participants. The study of hazard perceptions became a hands-on research experience for those taking the seminar. Another seminar based on the urban climate project was held in Geography for LTER researcher graduate students (11 took the class) in fall 1999.

CAP LTER public outreach activities were not limited to educational audiences. As an example, Environmental risk team members have developed contacts with state and county agencies and with citizens interested in environmental issues; findings will be communicated to these audiences. In addition, homeowner associations have embraced the <u>urban lakes project</u> and are collaborating by providing information about lake operation and management. The data is also useful to the newly developed Arizona Department of Environmental Quality Urban Lake Task Force. This body will review urban lake issues and determine whether state water quality standards should be applied to urban lakes.

CAP LTER participants presented research findings to additional public and professional presentations (see Section VII).

## **VI. CONTRIBUTIONS**

#### **Contributions within Disciplines**

Several overarching projects are contributing baseline data upon which to build future work and projections. The <u>Hierarchical Patch Dynamics Modeling (HPDM) project</u> serves as a synthesizing device and is crucial for integrating data obtained from individual projects. HPDM is laying important groundwork for understanding how the spatial pattern of land use has changed in the past and how it will change in future. It is equally important for understanding the effects of land-use change on ecological processes. The <u>historic land-use</u> synthesis provides an overall understanding of historical land use and

change for the study area. The <u>remote sensing and patch typology</u> activities have drawn on land-use data for Maricopa County (past, present, and future) to provide a higher spatial resolution database for more accurate ecological modeling and monitoring of the urban ecosystem. The database will be used to increase the accuracy of future governmental land-use decisions and databases.

A wide range of individual studies in the realm of biology, botany, and zoology are contributing to our understanding of the processes and impacts of urbanization in an ecological framework, often working in uncharted territory. For example, there has been surprisingly little ecological research conducted on <u>arthropods</u> in urban environments, so fundamental information about how various facets of urbanization affect the diversity and distribution of ground arthropods may have important ramifications on ecosystem-level trophic dynamics, nutrient cycling, and other functions from the diverse roles that arthropods play in ecosystems. Our sampling has revealed a diverse arthropod fauna characteristic of each land-use type, which may be useful in indicating latent effects of urban development.

These preliminary results of the <u>arbuscular mycorrhizal (AM) fungi</u> study indicate that, shortly after urban development (25 years), species richness of AM fungi is similar to that found in the adjacent Sonoran Desert. Because so little is know about AM fungi in urban ecosystems, our preliminary results are a unique contribution to the knowledge of this important group of organisms. The results of a <u>habitat fragmentation</u> study contain several wide-ranging implications that touch on many avenues of research. This project provides one of the first large-scale studies of urbanization and habitat fragmentation on plant community structure, especially in a desert biome. It will test various theories of landscape ecology concerning the effects of landscape fragmentation. Habitat fragmentation in an urban matrix incorporates many complex variables that more traditional studies have not analyzed. The urban matrix itself is a varied and dynamic landscape not easily modeled. Despite this complexity, this project shows that even fast-changing urban matrices produce habitat fragments with similar properties to those of slowly changing land bridge islands over much longer time scales.

The <u>urban lakes project</u> is providing information to ecologists and urban planners about how water sources influence the quality of urban lakes, the extent to which urban lakes become sinks for contaminants from urban runoff, and knowledge of changes to be anticipated as the lakes age.

The detailed <u>nitrogen mass balance</u> is apparently a first for an agro-urban ecosystem and is therefore a landmark effort. In particular, the influence of high nitrogen inputs and modified hydrology have been integrated into a conceptual model of nitrogen cycling in human-dominated ecosystems. A groundwater nitrogen mass balance is an important part of the whole-system nitrogen mass balance. This information can also be used to help guide more responsible use of commercial fertilizers by accounting for the use of high nitrate content groundwater for irrigation. The determination of spatial-temporal trends and controlling factors of groundwater nitrate is the key of future modeling work.

The <u>labor market dynamics</u> project provides 2 major intellectual contributions. First, there is little research that investigates how and why economic changes in the location and character of jobs are affecting gender, social class, and racial/ethnic equity. In addition, past research does not take into account that economic changes are not uniform in different parts of the country. Most social science research in the 1980s and early 1990s focused on economic decline in the East without considering the growing economies of the South and West. Second, we plan to compare economic restructuring and the spatial relocation of jobs over a 15-year period in the Phoenix and Baltimore Metropolitan Statistical Areas (MSAs). As a thriving Sunbelt city, Phoenix has experienced rapid growth in population and jobs, including manufacturing jobs. Baltimore fits the more typical pattern in the Northeast of population loss and deindustrialization. Manufacturing employment declined through the 1970s and 1980s. By studying these 2 areas, we can compare 2 sets of economic conditions that both characterize the national experience in recent years. We can also compare the effect of economic change in African American communities (Baltimore's largest minority) with Hispanic communities (Phoenix's largest minority).

## **Contributions to Other Disciplines**

The remote sensing and patch typology project has already lead to applications beyond the discipline and the CAP LTER: 1) the analysis tools developed provide a test case for future remote sensing of arid regions and urban metropolitan areas (in association with the NASA ASTER program); 2) the use of band ratio techniques to investigate man-made surficial materials as well as natural surfaces is a new and potentially important contribution to the remote sensing classification of cities; and 3) the availability of data products on the WWW will allow for immediate data access by participating scientists with possible extension to general public access for selected data products. The Geologic Remote Sensing Laboratory (GRSL) at ASU has produced research and data products that will be of use to the ecological, biological, geological, and social science disciplines. Land-cover classifications for the Phoenix metropolitan region are immediately useful for patch dynamics modeling and provide a baseline database for social science research. Vegetation indices for the Phoenix metropolitan area provide information useful to understanding biomass flux, water use, carbon and nitrogen budgets, and geomorphic processes operating within urban park and undeveloped regions. Understanding of hillslope soil processes and pediment geomorphology operating within the semiarid to arid regions of the CAP LTER site has been increased. The lab is also responsible for acquiring data from over 100 of the world's fastest growing urban centers and producing near real-time land-cover classifications 2 times/year.

The <u>plant community survey</u> will provide one of the first large-scale studies of urbanization and habitat fragmentation on plant community structure, especially in a desert biome. This project will test theories of landscape ecology concerning the effects of landscape fragmentation. Results from the graduate student <u>habitat fragmentation</u> study will be relevant to botanists studying the effects of fragmenting landscapes on plant species abundance and diversity. Fragmentation effects on various trophic levels of vertebrates have variable top-down influences on plant species within a fragment. The data shows that negative effects on plant communities may be predicted by the rapid population growth of herbivores, which are in turn affected by particular land uses adjacent to desert remnants and island biogeographic variables that determine predator abundance. The pilot phase of the <u>urban landscaping practices</u> study answered preliminary questions about urban plant ecology and allowed us to revise these questions to include long-term monitoring considerations. Little research has been done in the area of urban horticultural ecology; this work is unique in both horticulture and ecology and might offer a useful bridge between the disciplines. It also offers many opportunities for collaborative research between social and natural scientists because horticulture is a science closely linked to human influence.

Several unique aspects of developing a <u>mass balance</u> for an urban system have been enlightening to ecologists, e.g., the importance of vertical exchange between the aquifer and ground surface, the concept of "patchiness" with respect to input loadings, and the importance of combustion processes and ecological impacts of near-source deposition. The concept of using whole-ecosystem mass balances is novel to engineers, although the concept of mass balances at smaller scales is ubiquitous. Findings from this work were presented to the Association of Environmental Engineering Professors "Research Frontiers" conference. In follow-up workshops to develop a research strategy document, the role of environmental engineers in studying and managing urban ecosystems was a major theme of discussion. We have now formed an "ecological feedbacks" discussion group comprising ecologists, sociologists, planners, anthropologists, and other disciplines. Results from several early projects—nutrient synthesis, urban climate, plant productivity, and others—are being discussed in the context of ecological feedbacks: how do human alterations of the environment affect our lives, using quantifiable measures?

The <u>urban lakes</u> study will provide data for the field of phycology about the distribution of algal populations and species composition over time and in relation to certain variables (water type, nutrients, treatments, etc.).

The <u>urban fringe</u> is a place of ecological disturbance where open desert and agricultural land is being converted to human uses. The urban fabric formed by water and sewer infrastructure creates a new ecological framework of urban landscape. LTER scientists from a variety of disciplines should be able to

use <u>historic land-use</u> data to supplement data they are collecting at the sites currently. The historic data can also be used as an input to predictive land-use models.

This <u>social area analysis</u> is an interdisciplinary project that links social processes with ecosystem outcomes. Specifically, it will provide evidence about the relationship between socioeconomic heterogeneity and heterogeneity of urban landscapes. The social area indicators data may provide a launching point for other interdisciplinary work relating sociodemographic and ecosystem processes. The <u>environmental risk</u> project contributes to the rapidly growing field of environmental equity. More generally, the project is situated at the intersection of social and natural science, ethics and policy, representing a new, integrative style of research. Its main contribution to date is demonstrating that analyses that rely solely on the presence of large-quantity generators or on the volume of toxic releases can be quite misleading. Instead, it is essential to take account of the toxicity of releases. Secondarily, because it is situated in Phoenix, the project offers a valuable contrasting case to other studies of environmental equity, which tend to be sited in the Northeast or South. Finally, by studying the shift of industry from center to periphery (and from traditional industries, such as foundries, to new industries, such as computer component manufacture), the project adds a forward-looking dimension to the environmental equity literature. Our most striking result, the comparison of weighted and unweighted releases, suggests that apparently clean new industry may harbor significant environmental hazards.

## **Contributions to Human Resources Development**

The CAP LTER project provides a powerful framework for training graduate students, nourishing cross-disciplinary projects, and contributing to the new and growing field of urban ecology. Our project is committed to engaging pre-college students and teachers, community organizations, governmental agencies, industry, and the general public in disseminating and sharing our findings. Both NSF and ASU support over 20 graduate students a semester, each immersed in the research at hand and working together as a cohort for the project at large. Graduate students are currently drawn from a wide range of university programs and departments, including: anthropology, biology, curriculum and instruction, engineering, economics, geography, geological sciences, plant biology, and sociology. Our successful grant proposal to the NSF's IGERT program has added 8 IGERT Fellows and 13 IGERT Associates (many of the latter are CAP LTER RAs) to this active group of graduate students. The IGERT program is integrated with CAP LTER activities; for example, IGERT students have formed a reading group in urban ecology, participate in the monthly ASC meetings, and are designing research projects (both independent and collaborative) that contribute to our understanding of a complex urban ecosystem.

The <u>Ecology Explorers</u> program (details are provided below and in the Educational and Outreach section) serves the K-12 community and has a growing cadre of teachers who have completed workshops and internships associated with CAP LTER research projects. They, in turn, draw upon CAP LTER resources to actively involve students in collecting and analyzing data drawn from an urban setting.

## **Contributions to Resources for Research and Education**

CAP LTER's university setting enhances the ability to conduct, communicate, and synthesize our research activities. Faculty members have expanded their courses to include a consideration of urban ecology and, in some cases, have designed new courses to accommodate CAP LTER research interests. For example, the Biology Department offered a seminar in urban ecology in the first and current year of the project, and last year the <u>river channel change</u> project contributed to the multidisciplinary education of 30 graduate students in botany, zoology, biology, agriculture, planning, geology, and geography by combining the study with a graduate course taught through the Geography Department.

In addition, graduate assistants gain exposure to interdisciplinary research, the importance of longterm datasets, metadata, and data archiving, as well as experience in database design and management, and lab processing and analysis. The Goldwater Lab for Environmental Science has been expanded to accommodate CAP LTER's analytical needs and provide graduate student training on instruments housed

in this facility. Data collected as part of the <u>remote sensing</u> lab's research programs is archived at the GRSL and is available to CAP LTER researchers and graduate students. This archive includes data collected within the study area as well as many other sites through the western U.S. As such, it represents a rich source of data for future faculty and graduate student research. Data products produced by the GRSL are available for use as class and presentation materials and have been used both for K-12 and college-level classes and presentations. The datasets that result from the <u>historic land-use</u> project can be used for further research as well as in GIS, geography, planning, or other instruction.

<u>Ecology Explorers</u> enhances the teaching and learning of science, inquiry-based learning, and critical thinking skills in the K-12 realm. Three schoolyard supplements and additional corporate and foundation monies support activities that promote scientific inquiry through schoolyard ecology. These activities engage students and teachers in "real" university-level science projects; enhance the use of technology in the classrooms via the Web site and databases; offer stimulating research experiences that enhance teaching; and provide an interface between the scientific community and schools to facilitate science standards reform. To date there has been student/teacher participation in plant survey, ground arthropod survey, bird survey, plant/insect interaction, and water sampling efforts.

#### **Contributions beyond Science and Engineering**

By taking the long-term view of complex issues that defy simple explanation, not simply the circumstances we find ourselves into today, CAP LTER is striving to understand the social, economic, and biological forces that drive these processes. We are working with our community partners to define the issues and processes that shape our city. Project results are percolating that may offer contributions beyond science and engineering. CAP LTER activities and research potentially provide information for planning urban growth, especially in sensitive ecosystems. Our work also has the potential to reach many nontraditional audiences through our "backyard ecology" outreach efforts.

The <u>plant community survey</u> will provide information needed for planning urban growth, especially in sensitive ecosystems. Results from the <u>pollinator study</u> suggest that urban development can be designed to promote the conservation of pollinator bees. Specifically, preservation of desert and greater use of xeric landscaping rather than mesiscaping may help preserve this ecologically and economically vital group of organisms.

The <u>modeling</u> project is important for understanding how the spatial pattern of land use has changed in the past and how it will change in future. On the other hand, it is equally important for understanding the effects of land-use change on ecological processes. The modeling project is also crucial for integrating and synthesizing pieces of information obtained from individual projects.

The <u>urban fringe morphology</u> study will provide a current evaluation of the breadth of water and sewer infrastructure facilities and their relationship to land development, both at the urban fringe and throughout the city. <u>Historic land-use</u> data contributes to studies in planning, population studies, and cultural geography. The <u>labor market dynamics project</u> will expand our knowledge about the degree of progress toward the nation's equal employment opportunity goals. We have already attracted the attention of the U.S. Equal Employment Opportunity Commission (EEOC), which has agreed to let us use confidential data on the characteristics of workers employed by individual firms. This project will require the use of several datasets, and once we have assembled the pieces, we can pursue external funding to carry out our analyses. This project will also provide a base level of information for all CAP LTER scientists who seek on understanding of economic reasons that people settle within, and migrate to, particular locations in the Central-Arizona Phoenix region.

## **VII. PRODUCTS**

## **Publications in Refereed Journals**

In Press

- Bolin, B., E. Matranga, E. J. Hackett, E. K. Sadalla, K. D. Pijawka, D. Brewer, and D. Sicotte. In press. Environmental equity in a Sunbelt city: The spatial distribution of toxic hazards in Phoenix, Arizona. *Environmental Hazards*.
- Fagan, W. F., E. Meir, S. Carroll, and J. Wu. In press. The ecology of urban landscapes: Modeling housing starts as a density-dependent colonization process. *Landscape Ecology*.
- Graf, W. L. In press, 2001. The fluvial imperative: Connecting science and policy for America's rivers. Annals of the Association of American Geographers.
- Hope, D., S, Palmer, M. F. Billett, and J. J. C. Dawson. In press. Carbon dioxide and methane evasion from a temperate peatland stream. *Limnology and Oceanography*.
- Jenerette, G. D., and J. Wu. In press. Analysis and simulation of land use change in the central Arizona Phoenix region. *Landscape Ecology*.
- McIntyre, N. E., K. Knowles-Yánez, and D. Hope. In press. Urban ecology as an interdisciplinary field: Differences in the use of "urban" between the social and natural sciences. *Urban Ecosystems*.
- Palmer, S. M., D. Hope, M. F. Billett, and C. Bryant. In press. Sources of organic and inorganic carbon in a headwater stream: Evidence from carbon isotope studies. *Biogeochemistry*.

In Review

- Dawson, J. J. C., M. F. Billett, and D. Hope. In review. Diurnal variations in the carbon chemistry of two acidic upland streams in NE Scotland. *Freshwater Biology*.
- Luck, M., and J. Wu. Characterizing the landscape pattern of urbanization: An example from the Central Arizona Phoenix urban LTER.
- McIntyre, N. E., J. Rango, W. F. Fagan, and S. H. Faeth. In review. Ground arthropod community structure in a heterogeneous urban environment. *Landscape and Urban Planning*. Submitted

<u>Submitted</u>

- Baker, L. A., Y. Xu, L. Lauver, D. Hope, and J. Edmonds. Nitrogen balance for the Central Arizona-Phoenix ecosystem. Submitted to *Ecosystems*.
- Martin, C. A., and L. B. Stabler. Plant gas exchange and water status in urban desert landscapes. *Journal* of Arid Environments.

2000

- Brazel, A. J., N. Selover, R. Vose, and G. Heisler. 2000. The tale of two climates: Baltimore and Phoenix urban LTER sites. *Climate Research* 15(2):123-135.
- Christensen, P. R., J. Bandfield, V. E. Hamilton, D. Howard, M. Lane, J. Piatek, S. W. Ruff, and W. L. Stefanov. 2000. A thermal emission spectral library of rock-forming minerals. *Journal of Geophysical Research* 105:9,735-9,739.
- Collins, J. P., A. P. Kinzig, N. B. Grimm, W. F. Fagan, D. Hope, J. Wu, and E. T. Borer. 2000. A new urban ecology. *American Scientist* 88:416-425.
- Drewes, J. E., M. Sprinzl, A. Soellner, M. D. Williams, P. Fox, and P. Westerhoff. 2000. Tracking residual dissolved organic carbon using XAD-fractionation and <sup>13</sup>C-NMR spectroscopy in indirect potable reuse systems. *Vom Wasser* 93:95-107.
- Gober, P. 2000. In search of synthesis. Annals of the Association of American Geographers 90(1):1-11.
- Graf, W. L. 2000. Locational probability for a dammed, urbanizing stream, Salt River, Arizona. *Environmental Management* 25:321-335.
- Grimm, N. B., J. M. Grove, C. L. Redman, and S. T. A. Pickett. 2000. Integrated approaches to long-term studies of urban ecological systems. *BioScience* 70:571-584.
- Jenerette, G. D., and J. Wu. 2000. On the definitions of scale. *Bulletin of the Ecological Society of America* 81(1):104-105.

- Lauver, L., and L. Baker. 2000. Wastewater reuse: Implications for nitrogen export and retention in the Phoenix ecosystem. *Water Research* 34:2734-2760.
- McIntyre, N. E. 2000. Ecology of urban arthropods: A review and a call to action. Annals of the Entomological Society of America 93(4):825-835.
- Stabler, L. B., and C. A. Martin. 2000. Effect of irrigation frequency on growth and water use efficiency of two Southwest landscape plants. *Journal of Environmental Horticulture* 16:66-70.
- Wenninger, E. J., and W. F. Fagan. 2000. Effect of river flow manipulation on wolf spider assemblages at three desert riparian sites. *Journal of Arachnology* 28:115-122.
- Westerhoff, P., and D. Anning. 2000. Concentrations and characteristics of organic carbon in surface water in Arizona: Influence of urbanization. *Journal of Hydrology* 236:202-222.
- Wu, J. and Y. Qi. 2000. Dealing with scale in landscape analysis: An overview. *Geographic Information Sciences* 6(1):1-5.
- Zipperer, W. C., J. Wu, R. V. Pouyat, and S. T. A. Pickett. 2000. The application of ecological principles to urban and urbanizing landscapes. *Ecological Applications* 10(3):685-688.
- Aitkenhead, J., D. Hope, and M. F. Billett. 1999. The relationship between dissolved organic carbon in streamwater and soil organic carbon pools at different spatial scales. *Hydrological Processes* 13(8):1289-1302.
- Baker, M. A., and D. J. Pinkava. 1999. A new Arizona hybrid cholla, *Opuntia × campii* (Cactaceae). *Cactus and Succulents Journal* (Los Angeles) 71(6):320-322.
- Drewes, J. E., M. Sprinzl, A. Wendrock, M. D. Williams, P. Fox, and P. Westerhoff. 1999. Tracking residual DOC using XAD-fractionation and C<sup>13</sup>-NMR spectroscopy in indirect potable reuse. *Vom Wasser* 93:95-107.
- McDowell, L. B., and C. A. Martin. 1999. Landscape design and history affect urban plant gas exchange parameters. *HortScience* 34:549.
- McIntyre, N. E. 1999. Influences of urban land use on the frequency of scorpion stings in the Phoenix, Arizona, metropolitan area. *Landscape and Urban Planning* 45:47-55.
- Peterson, K. A., L. B. McDowell, and C. A. Martin. 1999. Plant life form frequency, diversity, and irrigation application in urban residential landscapes. *HortScience* 34:491.
- Redman, C. L. 1999. Human dimensions of ecosystem studies. *Ecosystems* 2:296-298.
- Stefanov, W. L., and P. R. Christensen. 1999. Comparative analysis of soil development on semiarid hillslopes using linear deconvolution of thermal infrared multispectral scanner (TIMS) data. *American Geophysical Union EOS Transactions* 80(46):442.
- Wu, J. 1999. Hierarchy and scaling: Extrapolating information along a scaling ladder. *Canadian Journal* of *Remote Sensing* 25(4):367-380.

## **Publications - Book Chapters**

2000

Wu, J. 2000. Desertification. In *Plant sciences for students*, R. Robinson, ed. Macmillan Reference, New York, NY.

Wu, J. 2000. *Landscape ecology: Pattern, process, scale and hierarchy*. Higher Education Press, Beijing. In Press

- Grimm, N. B., L. J. Baker, and D. Hope. In press. An ecosystem approach to understanding cities: Familiar foundations and uncharted frontiers. In *Understanding urban ecosystems: A new frontier for science and education*, A. R. Berkowitz, K. S. Hollweg, and C. H. Nilon, eds. Springer-Verlag, New York, NY.
- Kinzig, A. P., and J. M. Grove. In press. The urban environment. In *The encyclopedia of biodiversity*, S. Levin, ed. Academic Press, Inc.

<u>1999</u>

- Brazel, A. J., A. Anderson, and N. Selover. 1999. Microclimate and housing waves along the urban fringe, In *Proceedings Biometeorology and Urban Climatology at the Turn of the Millennium*, Int. Congress of Biometeorology & Int. Conference on Urban Climatology, 8-12 Nov. Sydney, AU (Preprint Paper on CD ROM).
- Ramsey, M. S., W. L. Stefanov, and P. R. Christensen. 1999. Monitoring world-wide urban land cover changes using ASTER: Preliminary results from the Phoenix, AZ, LTER site. Pp. 237-244 in *Proceedings of the 13<sup>th</sup> Applied Geol. Remote Sensing Conference*, Vancouver, British Columbia, Canada. Vol. 2.

## **Publications – Other**

Submitted

Robinson, S. E., and Arrowsmith, J R. Quaternary mapping of a desert piedmont using NS001 and TIMS remote sensing datasets. Open File Report 2000-xx, Arizona Geological Survey, Tucson, Arizona, 10 pp. and 4 plates.

## **Grant Awards and Proposals Submitted**

Awarded in 2000

- "16th Annual Symposium of the International Association of Landscape Ecology," (\$1,500). U.S. Chapter Arizona Commission on the Arts. L. Musacchio, PI.
- "A Hierarchical Patch Dynamics Approach to Regional Modeling and Scaling," U.S. EPA, 1/1/2000-1/1/2003. J. Wu and D. Green, PIs.

"Ecology Explorers Summer Teacher Internship," (\$25,000). Arizona Community Foundation.

- "Faculty Grant-In Aid Award," 2000-2001, graduate student support. S. Harlan, PI.
- "Identification of Urban Particulate Source Regions Using Remote Sensing: Classification of Landsat ETM Data for the Nogales, AZ Area," (\$31,554). Southwest Center for Environmental Research and Policy, 2000-2001. P. Christensen, PI; W. Stefanov, M. Ramsey Co-PIs.
- "Integrative Graduate Education and Research Training in Urban Ecology," (\$2,698,494), National Science Foundation, IGERT, 2000-2005. S. Fisher, PI/PD, C. Redman Co-PI/PD; W. Graf, N. Grimm, E. Hackett, Co-PIs.
- "Landscape Change at the Urban Fringe: Interactions Between Geology, Ecology, and Culture in Phoenix," (\$3,000). Mini-Plus Grants for Interdisciplinary Team Research, Herberger Center for Design Excellence, Arizona State University. L. Musacchio, J. R. Arrowsmith, and S. Robinson, Co-PIs.
- "UMEB: Diverse Approaches to Environmental Research." (\$215,983). National Science Foundation, 1999-2003. D. Pearson, PI/PD; J. Collins, S. Faeth, N. Grimm, R. Rutowski, Co-PIs.
- Two CAP LTER Supplements: "LTER Schoolyard Supplement," (\$15,000); "CAP LTER REU Supplement" (\$15,000). National Science Foundation. C. Redman and N. Grimm, Co-PIs.
  Submitted
- Submitted
- "Down to Earth Science: Graduate Teaching Fellows in K-12 Education." (\$1,397,825) National Science Foundation, 2000-2003. B. Ramakrishn, PI/PD; C. Redman, F. Staley, P. Christensen, S. DiGangi, Co-PIs. Other LTER participants: T. Craig, N. Grimm, M. Elser, M. Nelson, and S. Williams.

# **Professional Presentations at Regional, National, and International Conferences** 2000

Anderson, S., and A. J. Brazel. 2000. A look at spatial and temporal climate change on the urban fringe. Presented at 14-18 August 2000, *Third Symposium on the Urban Environment*, American Meteorological Society, University of California, Davis.

- Baker, K. S., B. Benson, J. Brunt, N. Gardiner, D. L. Henshaw, E. Melendez, J. Porter, P. McCartney, and D. Steigerwald. 2000. LTER information management: Paradigm shift or paradigm stretch? Poster presented at 2-4 August 2000, *Long-Term Ecological Research: Unifying Principles and Global Applications*, LTER All Scientists Meeting, Snowbird, UT. *Ecological Society of America* 85<sup>th</sup> *Annual Meeting Abstracts* p. 400.
- Baker, L. 2000. Ecosystem-level nutrient dynamics: Cross-comparisons. Workshop presented at 2-4 August 2000, Long-Term Ecological Research: Unifying Principles and Global Applications, LTER All Scientists Meeting, Snowbird, UT.
- Blair, J. M., M. J. Taylor, and A. Brazel. 2000. Urban climate change: Defining the magnitude of islands and oases. Poster presented at 19 January 2000, CAP LTER Second Annual Poster Symposium, Center for Environmental Studies, Arizona State University, Tempe.
- Bolin, R. 2000. Environmental equity in a Sunbelt city. Presented at May 2000, Urban Affairs Association, Los Angeles, CA.
- Bolin, R., E. Hackett, D. Pijawka, E. Sadalla, D. Brewer, E. Matranga, and D. Sicotte. 2000. Environmental equity in a Sunbelt city. Poster presented at 19 January 2000, CAP LTER Second Annual Poster Symposium, Center for Environmental Studies, Arizona State University, Tempe.
- Bolin, R., E. Matranga, E. Hackett, E. Sadalla, D. Pijawka, D. Brewer, and D. Sicotte. 2000. Environmental equity in a Sunbelt city. Poster presented at 2-4 August 2000, *Long-Term Ecological Research: Unifying Principles and Global Applications*, LTER All Scientists Meeting, Snowbird, UT. *Ecological Society of America 85<sup>th</sup> Annual Meeting Abstracts* p. 370.
- Bolin, R., E. Matranga, A. Nelson, E. Hackett, D. Pijawka, D. Brewer, and D. Sicotte. 2000. The ecology of risk in a Sunbelt city: A multi-hazard spatial analysis. Poster presented at 2-4 August 2000, Long-Term Ecological Research: Unifying Principles and Global Applications, LTER All Scientists Meeting, Snowbird, UT. Ecological Society of America 85<sup>th</sup> Annual Meeting Abstracts p. 375.
- Brawley-Chesworth, A., and P. Westerhoff. 2000. Fate of MIB and Geosmin in surface water treatment plants. Presented at May 2000, AWPCA Annual Conference, Mesa, AZ.
- Brazel, A. J., and G. M. Heisler. 2000. Some considerations in using climate data from existing weather stations or installing stations for research in Baltimore and Phoenix urban LTER sites. Presented at 14-18 August 2000, *Third Symposium on the Urban Environment*, American Meteorological Society, University of California, Davis.
- Bruce, D., P. Westerhoff, M. Sommerfeld, L. Baker, M-L. Nguyen, H. Qiang, T. Dempster, and D. Lowry. 2000. Occurrence and potential causes of Geosmin and MIB in Arizona drinking waters. Presented at May 2000, AWPCA Annual Conference, Mesa, AZ.
- Chambers, F. B., and A. J. Brazel. 2000. Heating and cooling in Colorado mining towns. Presented at 14-18 August 2000, *Third Symposium on the Urban Environment*, American Meteorological Society, University of California, Davis.
- Clark, K. B., G. D. Jenerette, and J. J. Rango. 2000. Heterogeneous urban landscape structural effects on desert remnant bird species assemblages in Phoenix, Arizona. Poster presented at 19 January 2000, *CAP LTER Second Annual Poster Symposium*, Center for Environmental Studies, Arizona State University, Tempe.
- Compton, M., J. Hunter, and M. Sommerfeld. 2000. Urban lakes relationships between source water, lake age, water chemistry, and biota. Poster presented at 19 January 2000, *CAP LTER Second Annual Poster Symposium*, Center for Environmental Studies, Arizona State University, Tempe.
- Compton, M., J. Hunter and M. Sommerfeld. 2000. Urban Lakes Relationships Between Source Water, Lake Age, Water Quality and Biota. Presented at 14-15 April 2000, 44<sup>th</sup> Annual Meeting of the Arizona-Nevada Academy of Science, University of Arizona, Tucson, AZ. Journal of the Arizona-Nevada Academy of Science (Proceedings Supplement) 35:46.

- Cousins, J. R., and J. C. Stutz. 2000. Arbuscular mycorrhizal fungal species composition, richness, and abundance in the Phoenix metropolitan area. Poster presented at 19 January 2000, *CAP LTER Second Annual Poster Symposium*, Center for Environmental Studies, Arizona State University, Tempe.
- Davis, J., and J. Wu. 2000. A hierarchical patch dynamics modeling platform for modeling complex systems. Presented at 31 July-3 August 2000, *International Conference on Modeling Complex Systems*, Montreal, Canada.
- Edmonds, J. 2000. Strategies for the integration of social and biological sciences. Workshop presented at 2-4 August 2000, *Long-Term Ecological Research: Unifying Principles and Global Applications*, LTER All Scientists Meeting, Snowbird, UT.
- Edmonds, J., D. Hope, and N. Grimm. 2000. Spatial and temporal trends in surface waters moving through the Phoenix metropolitan area. Poster presented at 19 January 2000, *CAP LTER Second Annual Poster Symposium*, Center for Environmental Studies, Arizona State University, Tempe.
- Elser, M. M., S. Bestelmeyer, and R. Boone. 2000. Models for linking schoolyard ecology with LTER sites: What has worked and what hasn't. Workshop presented at 2-4 August 2000, *Long-Term Ecological Research: Unifying Principles and Global Applications*, LTER All Scientists Meeting, Snowbird, UT.
- Elser, M. M., and S. Williams. 2000. K-12 student contributions to the CAP LTER project. Poster presented at 19 January 2000, *CAP LTER Second Annual Poster Symposium*, Center for Environmental Studies, Arizona State University, Tempe.
- Elser, M. M., and S. L. Williams. 2000. Urban ecology and urban schools: A model for encouraging longterm research with school children and teachers. Poster presented at 6-10 August 2000, *Ecological Society of America 85<sup>th</sup> Annual Meeting*, Snowbird, UT. *Ecological Society of America 85<sup>th</sup> Annual Meeting Abstracts* p. 271.
- Esparza, M, and P. Westerhoff. 2000. Characterization of soluble microbial products during full-scale wastewater treatment. Presented at May 2000, *AWPCA Annual Conference*, Mesa, AZ.
- Fergason, K., R. Arrowsmith, and J. Tyburczy. 2000. Changes of groundwater elevation associated with Tempe Town Lake. Poster presented at February 2000, *Graduates in Earth and Life Sciences* Symposium, Arizona State University, Tempe, AZ.
- Fergason, K. C., J R. Arrowsmith, and J. A. Tyburczy. 2000. Changes of groundwater elevation associated with Tempe Town Lake. Poster presented at 19 January 2000, CAP LTER Second Annual Poster Symposium, Center for Environmental Studies, Arizona State University, Tempe.
- Fergason, K. C., Arrowsmith, J R., and Tyburczy, J. A. 2000. Changes of groundwater elevation associated with Tempe Town Lake. Presented at September 2000, *Arizona Hydrological Society Meeting*.
- Fink, J. H., C. L. Redman, and N. B. Grimm. 2000. Expanding a long-term ecological research project into a national urban environmental laboratory. Presentation at special session on "Earth Sciences in the Cities." (Abstract). EOS, Transactions of the American Geophysical Union 81:In press.
- Foster, D., N. Brokaw, B. McDowell, C. Redman, J. Thompson, and R. Waide. 2000. Importance of past and current human and natural disturbance in ecosystems. Workshop presented at 2-4 August 2000, *Long-Term Ecological Research: Unifying Principles and Global Applications*, LTER All Scientists Meeting, Snowbird, UT.
- Gries, C., W. Zhu, D. Hope, and S. Carroll. 2000. CAP LTER 'survey 200' update: First experiences and preliminary results. Poster presented at 19 January 2000, *CAP LTER Second Annual Poster Symposium*, Center for Environmental Studies, Arizona State University, Tempe.
- Grimm, N., L. Band, and D. Childers. 2000. Human modifications of hydrologic cycles: Effects on nutrient dynamics at local and regional scales. Workshop presented at 2-4 August 2000, *Long-Term Ecological Research: Unifying Principles and Global Applications*, LTER All Scientists Meeting, Snowbird, UT.

- Grimm, N. B. 2000. Urban ecosystems as a frontier for the millennium: New challenges for aquatic ecologists. Presidential address, Presented at May 2000, *North American Benthological Society Annual Meeting*. Keystone, CO.
- Grimm, N. B. 2000. Urban ecology and the challenge of integrating social and ecological sciences. April 2000, Plenary speaker, joint symposium of the *British Ecological Society* and the *Ecological Society* of America, Ecology: Achievement and Challenge, Orlando, FL.
- Grimm, N. B., M. A. Luck, and G. D. Jenerette. 2000. Multiple-scale analyses of ecosystem function and human-ecological interaction in an urban setting, the central Arizona - Phoenix ecosystem. Presented at 6-10 August 2000, *Ecological Society of America 85<sup>th</sup> Annual Meeting*, Snowbird, UT. *Ecological Society of America 85<sup>th</sup> Annual Meeting Abstracts*, p. 17.
- Grimm, N. B., and C. L. Redman. 2000. Central Arizona Phoenix LTER: Initial studies in a southwestern urban ecosystem. Poster presented at 2-4 August 2000, *Long-Term Ecological Research: Unifying Principles and Global Applications*, LTER All Scientists Meeting, Snowbird, UT.
- Harlan, S., A. Nelson, E. Hackett, R. Bolin, A. Kirby, and D. Pijawka. 2000. Phoenix area social survey. Poster presented at 2-4 August 2000, Long-Term Ecological Research: Unifying Principles and Global Applications, LTER All Scientists Meeting, Snowbird, UT. Ecological Society of America 85<sup>th</sup> Annual Meeting Abstracts, p. 375.
- Honker, A. M. 2000. Choices and consequences: An overview of Salt River flooding, 1891-present. Poster presented at 19 January 2000, CAP LTER Second Annual Poster Symposium, Center for Environmental Studies, Arizona State University, Tempe.
- Hope, D., J. Anderson, N. B. Grimm, and S. Boone. 2000. Atmospheric deposition across the CAP ecosystem: Some preliminary findings. Poster presented at 19 January 2000, CAP LTER Second Annual Poster Symposium, Center for Environmental Studies, Arizona State University, Tempe.
- Hope, D., J. Anderson, N. B. Grimm, and S. Boone. 2000. Atmospheric deposition across the Central Arizona–Phoenix LTER ecosystem: Some preliminary findings. Poster presented at 2-4 August 2000, *Long-Term Ecological Research: Unifying Principles and Global Applications*, LTER All Scientists Meeting, Snowbird, UT.
- Hope, D., J. Anderson, N. B. Grimm, and S. Boone. 2000. Atmospheric deposition in the Phoenix metropolitan area and its role in urban nutrient cycling. Poster presented at 6-10 August 2000, *Ecological Society of America 85<sup>th</sup> Annual Meeting*, Snowbird, UT.
- Hope, D., J. Anderson, N. B. Grimm, and S. Boone. 2000. Atmospheric deposition across the Central Arizona–Phoenix LTER site. Presented at 14-18 August 2000, *Third Symposium on the Urban Environment*, American Meteorological Society, University of California, Davis.
- Hunter, J., M. Compton, D. Crowl, and M. Sommerfeld. 2000. Diatoms of Town Lake. Presented at 14-15 April 2000 44<sup>th</sup> Annual Meeting of the Arizona-Nevada Academy of Science, University of Arizona, Tucson, AZ. Journal of the Arizona Nevada Academy of Science (Proceedings Supplement) 35:11.
- Jenerette, G., J. Wu, and N. B. Grimm. 2000. Nitrogen limitation and ecosystem self-organization: The effects of spatial heterogeneity. Paper presented at 6-10 August 2000, *Ecological Society of America* 85<sup>th</sup> Annual Meeting, Snowbird, UT. Ecological Society of America 85<sup>th</sup> Annual Meeting Abstracts, p. 127.
- Luck, M., G. D. Jenerette, and N. B. Grimm. 2000. The spatial scale of human ecological interactions: An analysis of effective urban size. Poster presented at 19 January 2000, *CAP LTER Second Annual Poster Symposium*, Center for Environmental Studies, Arizona State University, Tempe.
- Luck, M. A., G. D. Jenerette, J. Wu, and N. B. Grimm. 2000. Determining the size of urban landscapes: The urban funnel model and estimation of ecological footprint. Presented at 15-19 April 2000, Annual Meeting of International Association for Landscape Ecology, Fort Lauderdale, FL.

- Martin, C. A., J. C. Blank, K. A. Peterson, and L. B. Stabler. 2000. Urban land use affects landscape microclimate and CO<sub>2</sub> concentration. Poster presented at 19 January 2000, *CAP LTER Second Annual Poster Symposium*, Center for Environmental Studies, Arizona State University, Tempe.
- Martin, C. A., J. C. Blank, and L. B. Stabler. 2000. A comparison of microclimate in residential landscapes. Poster presented at 19 January 2000, *CAP LTER Second Annual Poster Symposium*. Center for Environmental Studies, Arizona State University, Tempe.
- Martin, C. A., and L. B. Stabler. 2000. Plant gas exchange in urban and suburban landscapes. Poster presented at 6-10 August 2000, *Ecological Society of America* 85<sup>th</sup> Annual Meeting, Snowbird, UT. *Ecological Society of America* 85<sup>th</sup> Annual Meeting Abstracts p. 308.
- Martin, C. A., L. B. Stabler, and A. J. Brazel. 2000. Summer and winter patterns of air temperature and humidity under calm conditions in relation to urban land use. Presented at 14-18 August 2000, *Third Symposium on the Urban Environment*, American Meteorological Society, University of California, Davis.
- Matranga, E., R. Bolin, D. Brewer, E. Hackett, D. Pijawka, and E. Sadalla. 2000. Technological hazards in the Southwest: Environmental equity and the demographics of risk. Poster presented at 19 January 2000, CAP LTER Second Annual Poster Symposium, Center for Environmental Studies, Arizona State University, Tempe.
- McCartney, P. 2000. The LTER network information system and beyond. Workshop presented at 2-4 August 2000, *Long-Term Ecological Research: Unifying Principles and Global Applications*, LTER All Scientists Meeting, Snowbird, UT.
- McCartney, P. H. 2000. Building a network of environmental data resources for central Arizona. Poster presented at 19 January 2000, *CAP LTER Second Annual Poster Symposium*, Center for Environmental Studies, Arizona State University, Tempe.
- McCartney, P., I. Robertson, and G. Cowgill. 2000. Using metadata to address problems of data preservation and delivery: Examples from the Teotihuacan Data Archiving Project. Paper presented at 6 April 2000, 65<sup>th</sup> Annual Society of American Archaeology, Philadelphia, PA.
- McIntyre, N. E., J. Rango, W. Fagan, and S. Faeth. 2000. Ground arthropod community structure in a heterogeneous urban environment. Poster presented at 19 January 2000, *CAP LTER Second Annual Poster Symposium*, Center for Environmental Studies, Arizona State University, Tempe.
- McIntyre, N. E., and M. E. Hostetler. 2000. Effects of urban land use on Hymenopteran pollinator community structure in a desert metropolis. Poster presented at 19 January 2000, *CAP LTER Second Annual Poster Symposium*, Center for Environmental Studies, Arizona State University, Tempe.
- Melack, J., T. Dunne, and N. Grimm. 2000. Development of coupled hydrological-biogeochemical models of materials transport at the landscape scale. Workshop presented at 2-4 August 2000, *Long-Term Ecological Research: Unifying Principles and Global Applications*, LTER All Scientists Meeting, Snowbird, UT.
- Mueller, E. C., and T. A. Day. 2000. Effects of urban ground cover on microclimate and landscape plant performance. Poster presented at 19 January 2000, *CAP LTER Second Annual Poster Symposium*, Center for Environmental Studies, Arizona State University, Tempe.
- Nelson, A., and S. Harlan. 2000. Labor market dynamics in a postindustrial city: A spatial and sectoral analysis of employment changes in the Phoenix MSA. Poster presented at 19 January 2000, *CAP LTER Second Annual Poster Symposium*, Center for Environmental Studies, Arizona State University, Tempe.
- Nelson, A., and S. Harlan. 2000. Labor market dynamics in a postindustrial city: A spatial and sectoral analysis of employment changes in the Phoenix MSA. Poster presented at 12-16 August 2000, 95<sup>th</sup> Annual Meeting of the American Sociological Association, Washington, D.C.

- Nelson, A., S. Harlan, T. Hogan, T. Rex, E. Hackett, R. Bolin, E. Sadalla, D. Pijawka, E. Burns, and A. Kirby. 2000. Phoenix area social survey. Poster presented at 19 January 2000, *CAP LTER Second Annual Poster Symposium*, Center for Environmental Studies, Arizona State University, Tempe.
- Nelson, A., E. Matranga, B. Bolin, E. Hackett, D. Brewer, D. Pijawka, D. Sicotte, and E. Sadalla. 2000. The distribution of technological hazards in the greater Southwest, 1991 to 1996. Poster presented at 2-4 August 2000, Long-Term Ecological Research: Unifying Principles and Global Applications, LTER All Scientists Meeting, Snowbird, UT. Ecological Society of America 85<sup>th</sup> Annual Meeting Abstracts p. 376.
- Nguyen, M-L., and P. Westerhoff. 2000. Sources and transport of DOC/DBP precursors in the CAP and SRP canals. Poster presented at May 2000, *AWPCA Annual Conference*, Mesa, AZ.
- Parmenter, B., S. Gage, S. Faeth, and N. McIntrye. 2000. Arthropod studies in the LTER network: Current assessments, cross-site activities, and future directions. Workshop presented at 2-4 August 2000, Long-Term Ecological Research: Unifying Principles and Global Applications, LTER All Scientists Meeting, Snowbird, UT.
- Peterson, K. A., and C. A. Martin. 2000. Construction of a questionnaire to examine the effects of socioeconomic factors on residential landscape plant preferences in communities with and without homeowners associations. Poster presented at 19 January 2000, CAP LTER Second Annual Poster Symposium, Center for Environmental Studies, Arizona State University, Tempe.
- Peterson, K. A., and C. A. Martin. 2000. Effects of planned residential community covenant codes and restrictions on vegetation structure. Poster presented at 2-4 August 2000, *Long-Term Ecological Research: Unifying Principles and Global Applications*, LTER All Scientists Meeting, Snowbird, UT. Ecological Society of America 85<sup>th</sup> Annual Meeting Abstracts, p. 392.
- Peterson, K. A., L. B. Stabler, and C. A. Martin. 2000. Irrigation application volumes in urban residential landscapes. 19 January 2000, CAP LTER Second Annual Poster Symposium, Center for Environmental Studies, Arizona State University, Tempe.
- Ramirez, L., J. Wallace, K. Dryden, and T. Craig. 2000. Impact of urbanization on an insect-plant interaction: bruchid beetles on blue palo verde. Poster presented at 19 January 2000, CAP LTER Second Annual Poster Symposium, Center for Environmental Studies, Arizona State University, Tempe.
- Ramsey, M. S. 2000. Mapping the city landscape from space: The Advanced Spaceborne Thermal Emission and Reflectance Radiometer (ASTER) Urban Environmental Monitoring Program. Presented at May 2000, invited American Geophysical Union Annual Spring Meeting, (UO1: Earth Sciences in the Cities Special Session).
- Ramsey, M. S., and W. L. Stefanov. 2000. The Advanced Spaceborne Thermal Emission and Reflectance Radiometer (ASTER) Urban Environmental Monitoring Program: Local results using airborne MASTER data from Phoenix, AZ. Presented at November 2000, invited *ERIM 14<sup>th</sup> Applied Geol. Remote Sensing Conference (MASTER Special Session)*, submitted for publication.
- Rango, J., N. McIntyre, W. Fagan, and S. Faeth. 2000. Ground arthropod structure in a heterogeneous urban community. Poster presented at 2-4 August 2000, *Long-Term Ecological Research: Unifying Principles and Global Applications*, LTER All Scientists Meeting, Snowbird, UT. *Ecological Society* of America 85<sup>th</sup> Annual Meeting Abstracts p. 373.
- Rango, J. J. 2000. Patch isolation and priority effects and the structure of arthropod communities inhabiting creosote bush (*Larrea tridentata*) in central Arizona. Paper presented at the 6-10 August 2000, *Ecological Society of America 85<sup>th</sup> Annual Meeting*, Snowbird, UT. *Ecological Society of America 85<sup>th</sup> Annual Meeting Abstracts*, p. 182.
- Redman, C. 2000. Human ecology and the LTER approach: Potential cooperation with social, behavioral, and economic scientists. Plenary presentation at 2-4 August 2000, *Long-Term Ecological Research: Unifying Principles and Global Applications*, LTER All Scientists Meeting, Snowbird, UT.

- Redman, C., and M. Grove. 2000. A framework for integrating core social science areas for the LTER network and opportunities for cross-site comparisons. Workshop presented at 2-4 August 2000, *Long-Term Ecological Research: Unifying Principles and Global Applications*, LTER All Scientists Meeting, Snowbird, UT.
- Reid, E. C., J. Hoppmann, C. S. Smith, J. Fry, and C. L. Redman. 2000. ASU CAP LTER historical land use study: Phase II. Poster presented at 19 January 2000, CAP LTER Second Annual Poster Symposium, Center for Environmental Studies, Arizona State University, Tempe.
- Roach, W. J., A. Coppola, and N. Grimm. 2000. Nutrient dynamics in arid urban fluvial systems: Canals and streams. Poster presented at 2-4 August 2000, *Long-Term Ecological Research: Unifying Principles and Global Applications*, LTER All Scientists Meeting, Snowbird, UT. *Ecological Society* of America 85<sup>th</sup> Annual Meeting Abstracts p. 384.
- Roach, W. J., A. Coppola, N. B. Grimm, D. Hope, G. D. Jenerette, M. Luck, and W. Zhu. 2000. Stream ecology in an urban environment: Research opportunities in Indian Bend Wash, Scottsdale, Arizona. Poster presented at 19 January 2000, CAP LTER Second Annual Poster Symposium, Center for Environmental Studies, Arizona State University, Tempe.
- Robinson, S. E., and J. R. Arrowsmith. 2000. Alluvial fan depositional events identified by cosmogenic dating. Presented at 14-15 April 2000, 44<sup>th</sup> Annual Meeting of the Arizona-Nevada Academy of Science, University of Arizona, Tucson, AZ.
- Selover, N. J. 2000. Local climate effects of a large urban lake on Tempe, AZ. Presented at 14-18 August 2000, *Third Symposium on the Urban Environment*, American Meteorological Society, University of California, Davis.
- Selover, N. J. 2000. Spatial variation in climate across the Phoenix, AZ, metropolitan area at various times scales. Presented at 14-18 August 2000, *Third Symposium on the Urban Environment*, American Meteorological Society, University of California, Davis.
- Sicotte, D. 2000. Environmental justice struggles in central Arizona. Poster presented at 2-4 August 2000, Long-Term Ecological Research: Unifying Principles and Global Applications, LTER All Scientists Meeting, Snowbird, UT. Ecological Society of America 85<sup>th</sup> Annual Meeting Abstracts, p. 389.
- Smith, C. S. 2000. Presentation at 3-6 May 2000, Urban Affairs Association 30th Annual Meeting, Los Angeles, CA.
- Sollner, A., P. Westerhoff, and P. Fox. 2000. Membranes vs groundwater recharge: balancing water quality considerations. Presented at May 2000, *AWPCA Annual Conference*, Mesa, AZ.
- Stabler, L. B., J. C. Blank, K. A. Peterson, and C. A. Martin. 2000. Summer temperature and CO<sub>2</sub> gradients in metropolitan Phoenix. Presented at *Life and Earth Science Graduate Research Symposium*, Arizona State University, Tempe.
- Stabler, L. B., J. C. Blank, K. A. Peterson, and C. A. Martin. 2000. Spatial gradients of temperature and CO<sub>2</sub> concentration in metropolitan Phoenix. Poster presented at 19 January 2000, *CAP LTER Second Annual Poster Symposium*, Center for Environmental Studies, Arizona State University, Tempe.
- Stabler, L. B., and C. A. Martin. 2000. Plant gas exchange in disparate land uses. Poster presented at 19 January 2000, CAP LTER Second Annual Poster Symposium, Center for Environmental Studies, Arizona State University, Tempe.
- Stabler, L. B., and C. A. Martin. 2000. Irrigation frequency affects growth and water use efficiency of two xeriphytic landscape plants. Presented at 23-26 July 2000, 97<sup>th</sup> International Conference of the American Society for Horticultural Science, Orlando, FL.
- Stabler, L. B., and C. A. Martin. 2000. Seasonal patterns of plant water status and gas exchange in two Sonoran Desert landscapes. Paper presented at 6-10 August 2000, *Ecological Society of America 85<sup>th</sup>* Annual Meeting, Snowbird, UT. Ecological Society of America 85<sup>th</sup> Annual Meeting Abstracts p. 211.
- Stabler, L. B., and C. A. Martin. 2000. Temporal and spatial patterns of temperature and CO<sub>2</sub> concentration in metropolitan Phoenix. Presented at 14-18 August 2000, *Third Symposium on the Urban Environment*, American Meteorological Society, University of California, Davis.

- Stabler, L. B., C. A. Martin, K. Peterson, and J. Blank. 2000. Effect of urban land use on vegetation cover and microclimate. Poster presented at 2-4 August 2000, *Long-Term Ecological Research: Unifying Principles and Global Applications*, LTER All Scientists Meeting, Snowbird, UT. *Ecological Society* of America 85<sup>th</sup> Annual Meeting Abstracts p. 373.
- Stefanov, W. L., and P. R. Christensen. 2000. Comparison analysis of soil development on semiard hillslopes using linear deconvolution of Thermal Multispectral Scanner (TIMS) data. Poster presented at 19 January 2000, CAP LTER Second Annual Poster Symposium, Center for Environmental Studies, Arizona State University, Tempe.
- Stefanov, W. L., M. S. Ramsey, and P. R. Christensen. 2000. Monitoring urban land cover change: An expert system approach to land cover classification of the Phoenix metropolitan area. Poster presented at 2-4 August 2000, *Long-Term Ecological Research: Unifying Principles and Global Applications*, LTER All Scientists Meeting, Snowbird, UT. *Ecological Society of America* 85<sup>th</sup> Annual Meeting Abstracts p. 387-388.
- Stiles, A., and S. Scheiner. 2000. Plant community responses to habitat fragmentation within the Phoenix metropolitan area. Poster presented at 19 January 2000, CAP LTER Second Annual Poster Symposium, Center for Environmental Studies, Arizona State University, Tempe.
- Tomalty, R. S., and A. J. Brazel. 2000. Urban influences on solar radiation in CAPLTER. Presented at 14-18 August 2000, *Third Symposium on the Urban Environment*, American Meteorological Society, University of California, Davis.
- Wu, J. 2000. Characterizing the spatial pattern of urban landscapes using a multiple scale approach: the effects of changing grain and extent. Poster presented at 19 January 2000, CAP LTER Second Annual Poster Symposium, Center for Environmental Studies, Arizona State University, Tempe.
- Wu, J. 2000. A landscape ecological approach to the study of urban systems. Presented at 15-19 April 2000, Proceedings of the 15<sup>th</sup> Annual Symposium of US-International Association of Landscape Ecology, Fort Lauderdale, FL., pp. 161.
- Wu, J. 2000. Hierachy and scaling. Presented at scaling from site to region workshop, 2-4 August 2000, Long-Term Ecological Research: Unifying Principles and Global Applications, LTER All Scientists Meeting, Snowbird, UT.
- Wu, J., and S. T. A. Pickett. 2000. New paradigms in urban ecology. Paper presented at 6-10 August 2000, *Ecological Society of America 85<sup>th</sup> Annual Meeting*, Snowbird, UT.
- Xu, Y., L. Baker, and P. Johnson. 2000. Groundwater nitrate accumulation in an arid agro-urban ecosystem, Phoenix, Arizona. Presented 30 May 2000, *American Geophysical Union Spring Meeting*, Washington, D.C.
- Zhu, W., and N. B. Grimm. 2000. Carbon and nitrogen cycling in urban remnant patches: The effect of fossil fuel combustion. Poster presented at 6-10 August 2000, *Ecological Society of America 85<sup>th</sup> Annual Meeting*, Snowbird, UT. *Ecological Society of America 85<sup>th</sup>* Annual Meeting Abstracts, p. 362.

- Baker, L., Y. Xu, L. Lauver, N. McPherson, and D. Hope. 1999. Nitrogen mass balance for the Phoenix ecosystem. Poster presented at the 22 January 1999, CAP LTER First Annual Poster Symposium, Center for Environmental Studies, Arizona State University, Tempe.
- Becker, T., M. Ormiston, and T. Hogan. 1999. The economic value of living near open space. Poster presented at the 22 January 1999, *CAP LTER First Annual Poster Symposium*, Center for Environmental Studies, Arizona State University, Tempe.
- Brazel, A. 1999. Simulations of urban climate in Scottsdale, AZ. Poster presented at the 22 January 1999, CAP LTER First Annual Poster Symposium, Center for Environmental Studies, Arizona State University, Tempe.

<sup>1999</sup> 

- Brazel, A. J., and G. Heisler. 1999. Long-term climate of Baltimore and CAP LTER. Poster presented at the 22 January 1999, *CAP LTER First Annual Poster Symposium*, Center for Environmental Studies, Arizona State University, Tempe.
- Clark, K. 1999. Vertebrate species responses to fragmenting habitat in an urban system. Poster presented at the 22 January 1999, *CAP LTER First Annual Poster Symposium*, Center for Environmental Studies, Arizona State University, Tempe.
- Clark, K., and R. Ohmart. 1999. Vertebrate species responses to fragmenting habitats in an urban system. Presented May 1999, 4<sup>th</sup> International Symposium on Urban Wildlife Conservation, Tucson, AZ.
- Compton, M., J. Hunter, and M. Sommerfeld. 1999. Urban lakes relationships between source water, lake age, and water quality and biota. Poster presented at the January 22, 1999, *CAP LTER First Annual Poster Symposium*, Center for Environmental Studies, Arizona State University, Tempe.
- Damrel, D., D. J. Pinkava, and L. R. Landrum. 1999. Phoenix flora data base. Poster presented at the 22 January 1999, CAP LTER First Annual Poster Symposium, Center for Environmental Studies, Arizona State University, Tempe.
- Edmonds, J., and D. Hope.1999. Spatial and temporal trends in surface waters moving through the Phoenix metropolitan area. Poster presented at the 22 January 1999, *CAP LTER First Annual Poster Symposium*, Center for Environmental Studies, Arizona State University, Tempe.
- Elser, M. 1999. CAP LTER K-12 education program. Poster presented at the 22 January 1999, *CAP LTER First Annual Poster Symposium*, Center for Environmental Studies, Arizona State University, Tempe.
- Figueredo, P. H., F. C. Chuang, and W. L. Graf. 1999. Analysis of temporal and spatial changes in the upper 48th Street reach of the Salt River using GIS (IDRISI). Poster presented at the 22 January 1999, *CAP LTER First Annual Poster Symposium*, Center for Environmental Studies, Arizona State University, Tempe.
- Gober, P., E. K. Burns, K. Knowles-Yánez, J. James, and K. Blevins. 1999. Rural-to-urban land conversion in metropolitan Phoenix. Poster presented at the 22 January 1999, *CAP LTER First Annual Poster Symposium*, Center for Environmental Studies, Arizona State University, Tempe.
- Green, D. M., M. Oleksyszyn, and C. M. Farley. 1999. CO<sub>2</sub> flux and enzyme activity under two patch type conversion scenarios. Poster presented at the 22 January 1999, *CAP LTER First Annual Poster Symposium*, Center for Environmental Studies, Arizona State University, Tempe.
- Grimm, N. B. 1999. Ecological investigations of a southwestern city: Preliminary findings from the Central Arizona - Phoenix Long-Term Ecological Research Project. Presented at November 1999, Invited speaker, Annual Meeting of the Association of Ecosystem Research Centers. Washington, D.C.
- Holloway, S. D. 1999. Surficial mapping of the Union Hills, central Arizona, based on thematic mapper simulator remote sensing imagery. Poster presented at the 22 January 1999, CAP LTER First Annual Poster Symposium, Center for Environmental Studies, Arizona State University, Tempe.
- Hope, D., A. H, Chan, and M. W. Naegeli. 1999. Nutrient and metal loadings on asphalt parking surfaces of the Phoenix area determined using simulated summer rainfall experiments. Poster presented at the 22 January 1999, CAP LTER First Annual Poster Symposium, Center for Environmental Studies, Arizona State University, Tempe.
- Hostetler, M. E., K. Knowles-Yánez, R. D. Ohmart, and D. Pearson. 1999. Land use and bird distributions in the Phoenix metropolitan area. Poster presented at the 22 January 1999, CAP LTER First Annual Poster Symposium, Center for Environmental Studies, Arizona State University, Tempe.
- Hostetler, M. E., and N. E. McIntyre. 1999. Effects of urban land use on pollinator-insect community structure. Poster presented at the 22 January 1999, *CAP LTER First Annual Poster Symposium*, Center for Environmental Studies, Arizona State University, Tempe.
- Knowles-Yánez, K., C. Moritz, M. Bucchin, C. L. Redman, J. Fry, P. McCartney, and J. Marruffo. 1999. Historic land use team: Generalized land use for CAP LTER study area. Poster presented at the 22

January 1999, CAP LTER First Annual Poster Symposium, Center for Environmental Studies, Arizona State University, Tempe.

- Kuby, M., E. Matranga, and S. Conway. 1999. Sustainability in Scottsdale: Geographic analysis of resource and waste flows. Poster presented at the 22 January 1999, CAP LTER First Annual Poster Symposium, Center for Environmental Studies, Arizona State University, Tempe.
- Lauver, L., and L. Baker. 1999. Nitrogen mass balance for wastewater in the Phoenix CAP LTER. Poster presented at the 22 January 1999, CAP LTER First Annual Poster Symposium, Center for Environmental Studies, Arizona State University, Tempe.
- McDowell, L. B., and C. A. Martin. 1999. Plant gas exchange in urban landscapes. Poster presented at the 22 January 1999, *CAP LTER First Annual Poster Symposium*, Center for Environmental Studies, Arizona State University, Tempe.
- McIntyre, N. E. 1999. Influences of urban land use on the frequency of scorpion stings in the Phoenix, Arizona, metropolitan area. Poster presented at the 22 January 1999, CAP LTER First Annual Poster Symposium, Center for Environmental Studies, Arizona State University, Tempe.
- McIntyre, N. E., J. Rango, S. Faeth, and W. Fagan. 1999. Effects of urban land-use type on groundarthropod communities. Poster presented at the 22 January 1999, *CAP LTER First Annual Poster Symposium*, Center for Environmental Studies, Arizona State University, Tempe.
- McIntyre, N. E., J. Rango, S. Faeth, and W. Fagan. 1999. Effects of urban land-use type on groundarthropod communities. Poster presentation at October 1999, *Second Annual Meeting of the Baltimore Ecosystem Study*, Baltimore, MD.
- Peterson, K. A., L. B. McDowell, and C. A. Martin.1999. Frequency and diversity of plant life forms in residential urban landscapes. Poster presented at the 22 January 1999, CAP LTER First Annual Poster Symposium, Center for Environmental Studies, Arizona State University, Tempe.
- Pyne, S., S. Schmieding, and S. Amerman. 1999. The ecology of urban fire: A methodological meditation, a research reconnaissance. Poster presented at the 22 January 1999, *CAP LTER First Annual Poster Symposium*, Center for Environmental Studies, Arizona State University, Tempe.
- Robinson, S., J R. Arrowsmith, D. E. Granger, and F. M. Phillips. 1999. Using cosmogenic dating nuclides to determined the chronology and geometry of alluvial fan deposits. Poster presented at the 22 January 1999, CAP LTER First Annual Poster Symposium, Center for Environmental Studies, Arizona State University, Tempe.
- Stefanov, W. L., M. S. Ramsey, and P. R. Christensen. 1999. Land cover classification of Maricopa County using Landsat thematic mapper data. Poster presented at the 22 January 1999, CAP LTER First Annual Poster Symposium, Center for Environmental Studies, Arizona State University, Tempe.
- Stiles, A., and S. Scheiner. 1999. The effects of urbanization on plant species diversity of remnant desert patches within metropolitan Phoenix. Poster presented at the 22 January 1999, *CAP LTER First Annual Poster Symposium*, Center for Environmental Studies, Arizona State University, Tempe.
- Stutz, J. C., and C. A. Martin. 1999. Arbuscular mycorrhizal fungal diversity along a temporal gradient in Phoenix urban landscapes. Poster presented at the 22 January 1999, CAP LTER First Annual Poster Symposium, Center for Environmental Studies, Arizona State University, Tempe.
- Swanson, S. J. 1999. Predicting biomass in the Phoenix Basin: integrating time series and spatial analysis of environmental data. Poster presented at the 22 January 1999, CAP LTER First Annual Poster Symposium, Center for Environmental Studies, Arizona State University, Tempe.
- Vining, E. C., J. B. Gallaher, and T. A. Day. 1999. Effects of urban ground cover on microclimate and landscape plant performance. Poster presented at the 22 January 1999, CAP LTER First Annual Poster Symposium, Center for Environmental Studies, Arizona State University, Tempe.
- Wu, J. 1999. Effects of disturbance on metapopulation dynamics and species coexistence: When and how does space matter? Presented at 29 July-3 August 1999, 5<sup>th</sup> World Congress on Landscape Ecology, International Association of Landscape Ecology, Snowmass, CO.

- Wu, J. 1999. Hierarchical modeling: A scaling ladder approach. Presented at 8-12 August 1999, 1999 Annual Meeting of the Ecological Society of America. Ecological Society of America. Spokane, WA.
- Wu, J., and D. G. Jenerette. 1999. Simulating the spatial and temporal dynamics of urban landscapes: model structure and preliminary results. Poster presented at the 22 January 1999, *CAP LTER First Annual Poster Symposium*, Center for Environmental Studies, Arizona State University, Tempe.
- Wu, J., D. Jenerette, and M. Luck. 1999. A hierarchical patch dynamics approach to urban landscape ecology. Presented at the 8-12 August 1999, Annual Meeting of the Ecological Society of America, Spokane, WA. Ecological Society of America Abstracts, p. 215.
- Wu, J., and M. Luck. 1999. Structural characteristics of the CAP LTER landscape in relation to urbanization. Poster presented at the 22 January 1999, CAP LTER First Annual Poster Symposium, Center for Environmental Studies, Arizona State University, Tempe.
- Xu, Y., L. Baker, and K. Wolfe. 1999. Temporal and spatial patterns in groundwater nitrogen in the Phoenix CAP LTER watershed. Poster presented at the 22 January 1999, *CAP LTER First Annual Poster Symposium*, Center for Environmental Studies, Arizona State University, Tempe.
- Zhu, W., D. Hope, and C. Gries. 1999. Studying urban patches in broad spatial and long-term temporal scales: A case example from Phoenix metropolitans. Presented at 14-15 October 1999, *Baltimore Ecosystem Study Annual Meeting*, Baltimore.
- Zhu, W., D. Hope, and C. Gries. 1999. Survey 200 update: First experiences and preliminary results. Presented at 14-15 October 1999, *Baltimore Ecosystem Study Annual Meeting*, Baltimore.

### **Community Outreach Presentations and other Miscellaneous Activities**

2000

- Bolin, R. 2000. Environmental equity in a Sunbelt city. April, presented in the Colloquium Series, Sociology Department, Arizona State University, Tempe, AZ.
- Bolin, R. 2000. Environmental equity in a Sunbelt city. April, presented to the Science and Technology Studies Department, Rensselaer Polytechnic Institute, Troy, NY.
- Fink, J. 2000. Project Phoenix 2100: Building a national urban environmental research agenda. Ecosystem Engineering Seminar presented 23 August 2000, Environmental Fluid Dynamics Program, Arizona State University, Tempe, AZ.
- Nash III, T. H. 2000. Effects of copper smelter on desert vegetation: A retrospective after 26 years. Seminar presented January 2000, Department of Biogeochemistry, Max Planck Institute for Chemistry, Mainz, Germany.

<u>1999</u>

- Gober, P. 1999. LTER and the potential for integrating social and natural science research. Paper presented 24 September 1999 to the Department of Geography, University of Toledo, Toledo, OH.
- Gober, P. 1999. LTER and the potential for integrating social and natural science research. Paper presented 5 November 1999 to the Department of Geography, University of South Carolina, Columbia, SC.
- Hope, D. 1999. Studying urban ecosystems: the Central Arizona–Phoenix Long Term Ecological Research project. September 1999, Seminar at Department of Biology, University of New Mexico, Albuquerque.

# Community Outreach Publications, News Articles about CAP LTER, and Other Non-Standard Publications

2000

Boudreau, D. 2000. Going buggin'. Chain Reaction 2:18-20.

- Boudreau, D. 2000. Phoenix: A city for the birds. Chain Reaction 2:21-22.
- Boudreau, D. 2000. Numbers tell the story...sometimes. Chain Reaction 2:24-25.
- Campbell, G. 2000. CAP-LTER takes research study to city streets. ASU Insight January 14, 2000.

- Hathaway, J. 2000. Urban ecology project brings real science to K-12, gets research assistance in the bargain. ASU College of Liberal Arts and Sciences News Spring 2000.
- Hathaway, J. 2000. IGERT program gives scientists training to tackle big questions. *Center for Environmental Studies Newsletter* 3(2):1.
- Ingley, K. 2000. Desert plants don't mean water savings, study hints. *The Arizona Republic* January 20, 2000:A1, A22.
- Kuby, L., ed. 2000. CAP LTER 200-point survey begins in spring! *Center for Environmental Studies Newsletter* 3(1):1.
- Kuby, L., ed. 2000. Spotlights: Tim Craig's Research on bruchid beetle populations with Valley schools. *Center for Environmental Studies Newsletter* 3(1):2.
- Martin, C. 2000. Spotlights: On Research: The CAP ecosystem: An urban forest in the Sonoran Desert. *Center for Environmental Studies Newsletter* 3(2):2.
- Medlyn, B. 2000. Company's workers make time to volunteer. The Arizona Republic April 1, 2000:1, 5.
- Redman, C. L. 2000. From the director's desk: Charles L. Redman. *Center for Environmental Studies Newsletter* 3(1):1.
- Redman, C. L. 2000. From the director's desk: Charles L. Redman. *Center for Environmental Studies* Newsletter 3(2):1.
- Redman, C. L. 2000. From the director's desk: Charles L. Redman. *Center for Environmental Studies Newsletter* 3(3):1.
- Soto, S. 2000. 'Research Review'' program airs Jan. 19. ASU Insight January 14, 2000.
- Trumble, T. 2000. Outdoor laboratory [photograph]. ASU Insight February 25, 2000.
- Webster, G. 2000. Helping out with ASU project doesn't bug E. Valley students. *East Valley Tribune* May 10, 2000.
- <u>1999</u>
- Anonymous. 1999. Keeping watch over Arizona's future. ASU Insight February 2, 1999.
- Anonymous. 1999. A new (bird) resource for REALTORS<sup>®</sup>. August, *Phoenix REALTOR<sup>®</sup> Forum* 1(8):8.
- Anonymous. 1999. CAP-LTER project studies arid land ecosystems. *The Arizona Republic* October, 3, 1999:ASU4.
- Brazel, T. 1999. The tale of two climates: CAP LTER and BES. *Center for Environmental Studies Newsletter* 2(3):1.
- Campbell, G. 1999. Program brings faculty, students closer to nature. ASU Insight January 29, 1999:8.
- Campbell, G. 1999. Teachers go back to school for research project. ASU Insight July 2, 1999:4.
- Hathaway, J. 1999. Study suggests Phoenix ideal for bird lovers. ASU Insight April 2, 1999.
- Hathaway, J. 1999. Phoenix a city for the birds. ASU Research Fall 1999:8.
- Kuby, L., ed. 1999. The changing urban fringe: research directions for CAP LTER. *Center for Environmental Studies Newsletter* 2(1):1.
- Kuby, L., ed. 1999. Spotlights. Research: Historic land use project. *Center for Environmental Studies Newsletter* 2(1):2.
- Kuby, L., ed. 1999. CAP LTER: Where are we after one year? *Center for Environmental Studies* Newsletter 2(2):1.
- Kuby, L., ed. 1999. Spotlights: Research: Environmental risk and risk perception in central Arizona -Phoenix. *Center for Environmental Studies Newsletter* 2(2):2.
- Kuby, L., ed. 1999. Spotlights: REU in urban ecology. *Center for Environmental Studies Newsletter* 2(3):2.
- McCartney, P. 1999. CAP LTER bird survey and web catalog. *Databits: Information Management Newsletter of the LTER*, Spring 1999. http://www.lternet.edu/documents/Newsletters/DataBits/ 99spring.html

- McCartney, P. 1999. Extensible markup language and data management across the Internet. *Databits: Information Management Newsletter of the LTER*, Fall 1999. http://www.lternet.edu/documents/ Newsletters/DataBits/99fall.html
- McCartney, P. 1999. Data management collaboration: LTER sites BES and CAP. *Databits: Information Management Newsletter of the LTER*, Fall 1999. http://www.lternet.edu/documents/Newsletters/DataBits/99fall.html
- McCartney, P. 1999. What is Z39.50? *Databits: Information Management Newsletter of the LTER*, Fall 1999. http://www.lternet.edu/documents/Newsletters/DataBits/99fall.html
- Redman, C. L. 1999. From the director's desk: Charles L. Redman. *Center for Environmental Studies Newsletter* 2(1):1.
- Redman, C. L. 1999. From the director's desk: Charles L. Redman. *Center for Environmental Studies* Newsletter 2(2):1.
- Redman, C. L. 1999. From the director's desk: Charles L. Redman. *Center for Environmental Studies Newsletter* 2(3):1.
- Sprott, P., ed. 1999. Central Arizona Phoenix LTER launches new education program. *The Network News* Spring 1999:2.
- Sprott, P., ed. 1999. Central Arizona Phoenix LTER integrates social and natural scientists. *The Network News* Spring 1999:2.
- Sprott, P., and D. Ebert-May. 1999. LTER holds first education workshop. *The Network News* Spring 1999:10.
- Watson, L. 1999. Study shows scorpions like Tempe. State Press August 24, 1999:1-2.

Webster, G. 1999. Science Day plans to help children learn. The Tribune January 21, 1999:Local section.

# **Internal Publications, Reports, and Presentations** 2000

- McCartney, P. 2000. Report of the Long-Term Ecological Research Metadata Committee Meeting, February 2000, NET Office, Albuquerque.
- Stefanov, W. L. 2000. 1985, 1990, 1993, 1998 Land Cover Maps of the Phoenix, Arizona Metropolitan Area, Geological Remote Sensing Laboratory, Department of Geological Sciences, Arizona State University, Tempe, AZ, 4 Plates, scale 1:115,200.
- <u>1999</u>
- Knowles-Yánez, K, C. Moritz, J. Fry, C. L. Redman, M. Bucchin, and P. H. McCartney. 1999. Historic land use: Phase I report on generalized land use. Central Arizona–Phoenix Long-Term Ecological Research Contribution No. 1. Center for Environmental Studies, Arizona State University, Tempe, AZ.
- McCartney, P. 1999. ASU proposal to BDI. Contribution for 1999 Report of the LTER Information Management Annual Meeting. http://www.lternet.edu/cgi-bin/list.cgi?./Reports/Data-managementcommittee/1999-DM-committee-report
- McCartney, P. 1999. Information sharing and inreach. Contribution for 1999 Report of the LTER Information Management Annual Meeting. http://www.lternet.edu/cgi-bin/list.cgi?./Reports/Data-management-committee/1999-DM-committee-report
- McCartney, P. 1999. Metadata working group. Contribution for 1999 Report of the LTER Information Management Annual Meeting. http://www.lternet.edu/cgi-bin/list.cgi?./Reports/Data-managementcommittee/1999-DM-committee-report

## Theses and Dissertations, in Progress and Completed

### In progress

Anderson, S. Spatial and Temporal Change Detection through Integration of Geographic Information Science and Thermal Imagery: A Case Study Investigating Climate Change along the Urban Fringe (M.S., Geography, A. Brazel).

Applegarth, M. Pediment controls in the Sonoran Desert. (Ph.D., Geography, R. Dorn).

Clark, K. Vertebrate species composition of desert islands in Phoenix (M.S., Biology, R. D. Ohmart).

Damrel, D. A horticultural flora of the ASU Arboretum (M.S., Plant Biology, D. J. Pinkava).

- Edmonds, J. Understanding linkages between dissolved organic carbon quality and microbial and ecosystem processes in Sonoran Desert riparian-stream ecosystems (Ph.D., Biology, N. B. Grimm).
- Fergason, K. Microgravity monitoring of Tempe Town Lake hydrogeology (M.S., Geology, J R. Arrowsmith and J. Tyburczy).
- Holloway, S. Proterozoic and Quaternary geology of Union Hills, Arizona (M.S., Geology, J. R. Arrowsmith).
- Honker, A. A river sometimes runs through it: a history of Salt River flooding and Phoenix (Ph.D., History, P. Iverson and S. Pyne)
- Oleksyszyn, M. Native-exotic vegetation interactions in abandoned agricultural fields (M.S., Plant Biology, J. C. Stromberg).
- Peterson, K. A. Assessing impacts of socioeconomic factors and residential community ordinances on new urban landscape vegetation patterns (M.S., Plant Biology, C. A. Martin).
- Roberge, M. Desert urban hydrology: Human encroachment onto hillslope and channel systems (Ph.D., Geography, R. Dorn).
- Robinson, S. E. Understanding Quaternary landscape development in the Phoenix area using remote sensing and cosmogenic dating (Ph.D., Geology, J R. Arrowsmith and P. R. Christensen).
- Stabler, L. B. The urban forest and microclimate: Interactive and feedback effects on CO<sub>2</sub> and water cycling (M.S., Plant Biology, C. A. Martin).
- Stefanov, W. L. Soil development, hillslope geomorphology, and land cover in the Phoenix, Arizona region: Investigations using visible to mid-infrared remote sensing and laboratory spectroscopy (Ph.D., Geology, P. R. Christensen).
- Stiles, A. Influence of urbanization on vascular plant species diversity within desert remnant patches (Ph.D., Plant Biology, S. Scheiner).

Vining, E. Plant-microclimate interactions (M.S., Plant Biology, T. Day).

Xu, Y. A spatial model of N cycling within the Phoenix metropolitan ecosystem (Ph.D., Civil and Environmental Engineering, P. Johnson and L. Baker).

Completed

- Mark A. Compton. 2000. A Comparative Study of Desert Urban Lakes Receiving Well, Canal, and Effluent Source Waters (M.S., Plant Biology, M. Sommerfeld, August 2000).
- McPherson, N. 1999. Fate of 50 years of fertilizer N application sin the Phoenix ecosystem (M.S., Civil and Environmental Engineering, L. Baker).
- Stefanov, W. L. 2000. Investigation of hillslope processes and land cover change using remote sensing and laboratory spectroscopy (Ph.D., Geology, Christensen).
- Zschau, T. 1999. Effects of a copper smelter on desert vegetation: A retrospective after 26 years (M.S., Plant Biology, T. H. Nash).

### Collections

Urban arthropod collection (under development, M. Tseng)

#### Web Sites

http://caplter.asu.edu (1998: McCartney, Lindauer, Oliver, Shears, Kupiec); main CAP LTER site

#### CAP LTER Annual Report, 2000

http://caplter.asu.edu/explorers (1998: Lindauer, Casey, Elser, Folsom, Fears, Sommers); K-12 outreach http://caplter.asu.edu/ceslab (1999: McCartney, Rosales); documentation and use of CES Informatics Lab http://elwood.la.asu.edu/grsl/maps/data\_serv.html and http://elwood.la.asu.edu/grsl/lter/ (1998: Ramsey, Stefanov, Christensen); access to remote sensing data

http://ls.la.asu.edu/herbarium/herb13.htm (1999: Damrel, Pinkava, Landrum); The Phoenix Flora http://www.public.asu.edu/~fergason/rio/ (2000: Fergason) Tempe Town Lake groundwater research page http://lsweb.la.asu.edu/cmartin/martinlab.html (2000: Martin); urban horticultural ecology site

| Datasets  |  |              |
|---|--|--------------|
| LTER Produced Datasets                              | Description  | Status       |
| Aquatic Core Monitoring Dataset                     | Relational database, GIS layer showing project sample area, aquatic water quality study                            | In Prep      |
| Arthropods Dataset                                  | Relational database, GIS layer showing project sample area, arthropod population study                             | In Prep      |
| Bird Transect Survey Dataset                        | Relational database, GIS layer showing project sample area, bird transect survey                                   | Online       |
| Channel Change Dataset                              | ArcView coverages of channel change  | In Prep      |
| Dairy farm locations                                | GIS layer of dairy farm locations  | Submitted    |
| Fungi Dataset                                       | Relational database, GIS layer showing project sample area for fungi study   | In Prep      |
| Historic Climate Dataset                            | Historic climate data for Phoenix valley   | In Prep      |
| Nutrients and Data Synthesis Dataset                | Relational database, GIS layer showing project sample area: NUTRIENTS  | In Prep      |
| Desert remnant plant survey                         | Relational database, GIS layer showing project sample area for desert plant survey                                 | In Prep      |
| Quaternary Geomorphology Dataset                    | GIS layers showing project study area, geomorphology maps  | In Prep      |
| Residential Patch Types Dataset                     | Data tables on residential patches, GIS layer showing project sample area  | In Prep      |
| Urban Fire Ecology Dataset                          | GIS layer showing project sample area for urban fire study   | In Prep      |
| Urban Fringe Morphology Dataset                     | GIS layer showing project sample area for urban fringe study   | In Prep      |
| Urban Lakes study                                   | GIS layer showing project sample area for urban lakes study  | In Prep      |
| Lichens Resurvey Dataset                            | Relational database, GIS layer showing project sample area   | In Prep      |
| Vertebrates Dataset                                 | Relational database, GIS layer showing project sample area   | In Prep      |
| Phoenix flora database                              | Vascular plant checklist and distribution database   | Submitted    |
| Land Cover Classification                           | Relational database, Image showing land cover classifications for CAP LTER study area                              | Submitted    |
| Survey 200 Monitoring dataset                       | Relational database and GIS layers on monitoring data for 200 sample points  | In Prep      |
| Labor Market dataset                                | Relational database of calculated values derived from 1980 and 1990 census data                                    | In Prep      |
| NDVI vegetation density index                       | Image data of NDVI for CAP LTER Study area: 1975-1980, 1985-1998, 1999   | Submitted    |
| Soil-Adjusted Vegetation Index (SAVI)               | Image data of SAVI for CAP LTER Study area: 1975-1980, 1985-1998, 1999   | Submitted    |
| Bird Point Census count dataset                     | Relational database of point census bird count   | In Prep      |
| Bird Physiology Study dataset                       | Relational database of physiology and blood chemistry of birds   | In Prep      |
| Historic Landuse Phase 2                            | Detailed landuse change for Survey 200 sample locations  | In Prep      |
| Aquired Datasets**                                  |  |              |
| Census data 1980                                    | Proprietary database on CD Rom   | Restricted   |
| Census data 1990                                    | Proprietary database on CD Rom   | Restricted   |
| Landsat Thematic Mapper (TM)                        | Remote sensing imagery for Maricopa County portion CAP LTER study area, 1985-1990                                  | 8 Restricted |
| Landsat Multispectral Scanner (MSS),                | Remote sensing imagery for Maricopa County portion CAP LTER study, 1973-1980                                       | Restricted   |
| Landsat Enhanced Thematic Mapper (ETM);             | Remote sensing imagery for Phoenix metropolitan area, September 1999   | Restricted   |
| Advanced Very High Resolution<br>Radiometer (AVHRR) | Remote sensing imagery for, 1990, 1992, and 1993 on CDs  | Restricted   |
| Digital Orthophoto Quadrangles (DOQs)               | Remote sensing imagery at 1 meter/pixel for the Phoenix metropolitan region  | Restricted   |
| MODIS-ASTER (MASTER) Simulator                      | Remote sensing imagery; hyperspectral, high resolution data for the eastern Phoenix metropolitan region, July 1999 | Restricted   |
| Landiscor Aerial Orthophotography                   | High resolution, orthorectified color aerial photo mosaic, Phoenix metropolitan region                             | Restricted   |
| Marciopa Tax Accessors imagery                      | High resolution, rectified aerial photography for CAP LTER Study area  | Restricted   |
| City of Phoenix tax parcel boundary layer           |  | Restricted   |
| GDTC Street   | Updated street lines for Arizona   | Restricted   |

\*\*Restricted datasets are available to CAP LTER researchers

## VIII. PARTICIPANTS

### Individuals

| Individuals                            |                           |  |                              |
|--|---------------------------|--|------------------------------|
|  |                           | tigators/Project Directors                 |                              |
| Nancy B Grimm, Biology                 | 1997-present              | Charles L Redman, Center Env Studies       | 1997-present                 |
|  |                           |  |                              |
|  |                           | pal Investigator(s)                        |                              |
| Stuart G Fisher, Biology               | 1997-present              | Stanley H Faeth, Biology                   | 1997-present                 |
| Jianguo Wu, Life Sciences ASU W        | 1997-present              | William F Fagan, Biology                   | 1997-present                 |
| Alfredo G de los Santos, Maricopa      |                           | Patricia Gober, Geography                  | 1997-present                 |
| Comm Colleges                          | 1997-present              | Jeffrey M Klopatek, Plant Biology          | 1997-present                 |
| Steve S Carroll, Biology               | 1997-present              | Thomas H Nash III, Plant Biology           | 1997-present                 |
| Lawrence A Baker, Civil/Env Eng        | 1997-present              | Michael B Ormiston, Economics              | 1997-2000                    |
| Elizabeth K Burns, Geography           | 1997-present              | K David Pijawka, Plng/Lndscpe Des          | 1997-present                 |
| Phillip R Christensen, Geology         | 1997-present              | Milton R Sommerfeld, CLAS/Plant Bio        | 1997-present                 |
| Thomas A Day, Plant Biology            | 1997-present              | Frederick A Staley, Curr/Instruction       | 1997-present                 |
|  | -                         |  | -                            |
| CoPIs, C                               | Geoscience/Eng            | ineering Supplement, 1997-1999             |                              |
| Ramon Arrowsmith, Geology              | 1997-present              | Sandra L Houston, Civil/Env Eng            | 1997-present                 |
| William L Graf, Geography              | 1997-present              | Frederick R Steiner, Plng/Lnds Arch        | 1997-present                 |
|  | -                         | -  | -                            |
|  | Senior Pe                 | rsonnel: Managers                          |                              |
| Diane Hope, Field Project Mgr, CES/Bio |                           | Brenda L Shears, Admin Proj Mgr, CES       | 1997-present                 |
| Peter H McCartney, Info Mgr, CES       | 1997-present              |  |                              |
|  | 1                         |  |                              |
|  | Senior Perso              | onnel: Core Scientists                     |                              |
| James R Anderson, Mech/Aero Eng        | 1997-present              | Michael Kuby, Geography                    | 1997-1999                    |
| Robert C Balling, Geography            | 1997-present              | Leslie R Landrum, Plant Biology            | 1998-present                 |
| C. Michael Barton, Anthropology        | 1997-present              | Theresa A Markow, Plant Biology            | 1997-1998                    |
| Neil S Berman, Chem/Mat Eng            | 1997-present              | Chris A. Martin, Plant Biology 1997-prese  |                              |
| Robert Bolin, Sociology                | 1999-present              | James W. Mayer, Ctr for Solid State Sci    | 1998-1999                    |
| Ward W Brady, Resour Mgmt, ASU E       | 1997-1999                 | Rob Melnick, Morrisson Institute           | 1997-present                 |
| Anthony J Brazel, Geography            | 1997-present              | Laura R Musacchio, Plng/Lnds Arch          | 1999-present                 |
| John M. Briggs, Plant Biology          | 1999-present              | Michael Musheno, Center for Urban Inq      | 1997-1999                    |
| Timothy P Craig, Life Sciences, ASU W  |                           | Margaret C Nelson, Anthropology            | 1998-present                 |
| Lisa C. DeLorenzo, Public Affairs      | 1999-2000                 | Robert D Ohmart, Biology                   | 1997-present                 |
| Pierre Deviche, Biology                | 2000-present              | David L Pearson, Biology                   | 1997-present                 |
| Ronald I Dorn, Geography               | 1997-present              | Donald J Pinkava, Plant Biology            | 1997-present                 |
| Michael E Douglas, Biology             | 1997-present              | Stephen J Pyne, Biology                    | 1997-present<br>1998-present |
| James F. Eder, Anthropology            | 1998-present<br>1997-1999 | B.L. Ramakrishna, Plant Biology/CSSS       | 1998-present                 |
| James J Elser, Biology                 | 1997-1999<br>1997-present | Michael Ramsey, Geology                    | 1999-present<br>1997-present |
|  | 1997-present              |  | -                            |
| Joseph M. Ewan, Plng/Lnds Arch         | -                         | Glen E Rice, Anthropology                  | 1997-present                 |
| Patricia L Fall, Geography             | 1997-present              | Edward K Sadalla, Psychology               | 1998-present                 |
| H J S Fernando, Mech/Aero Eng          | 1997-present              | Samuel M Scheiner, Life Sci, ASU W         | 1997-present                 |
| Peter Fox, Civil & Environmental Engr  | 1997-1999                 | Arleyn W Simon , Anthropology              | 1997-present                 |
| Jana Fry, GIS Lab                      | 1997-present              | Andrew T. Smith, Biology                   | 1998-1999                    |
| Douglas M Green, Resour Mgmt, ASU I    | -                         | Katherine A Spielmann, Anthropology        | 1997-present                 |
| Corinna Gries, Plant Biology           | 1997-present              | Juliet C Stromberg, Plant Biology          | 1997-present                 |
| Edward J Hackett, Sociology            | 1998-present              | Edward Stump, Geological Sciences          | 1997-1998                    |
| Sharon Harlan, Sociology               | 1999-present              | Jean C Stutz, Plant Biology                | 1998-present                 |
| Timothy D Hogan, Economics             | 1997-present              | Stanley R Szarek, Plant Biology 1998-prese |                              |
| Paul C Johnson, Civil/Env Eng          | 1997-present              | James A Tyburczy, Geology                  | 1998-present                 |
| Mary R Kihl, CAED/Herberger Ctr        | 1997-present              | Sander van der Leeuw, Sorbonne, Paris      | 1999-present                 |
| Bradley Kincaid, Mesa Comm College     | 1997-1998                 | Rita Walton, Maricopa Assn of Govts        | 1997-present                 |
|  |                           |  |                              |

| Ann P. Kinzig, Biology                 | 1999-present         | Elizabeth A Wentz, Geography                               | 1997-present              |
|--|----------------------|--|---------------------------|
| Carol C Klopatek, Microbiology         | 1997-1999            | Paul C Westerhoff, Civil/Env Eng                           | 1997-present              |
| Glen S. Krutz, Political Science       | 1999-present         | Susan Wyckoff, Physics & Astr/ACEPT                        | 1997-present              |
|  |                      |  |                           |
|  |                      | Research Associates  |                           |
| Mark Hostetler, CES/Biology            | 1997-1999            | Amy L Nelson, CES  | 1999-present              |
| Madhusudan V Katti, CES/Biology        | 2000-present         | Eyal Shochat, CES/Biology                                  | 2000-present              |
| Kimberley Knowles-Yanez, CES           | 1997-1999            | Russell Watkins, CES                                       | 1999-2000                 |
| Nancy E McIntyre, CES/Biology          | 1997-2000            | Weixing X Zhu, CES/Biology                                 | 1999-2000                 |
|  | Oth                  | er Postdocs  |                           |
| Markus Naegeli, Biology/runoff study   | 1998-1999            |  |                           |
|  | 1770 1777            |  |                           |
|  | Other                | Collaborators  |                           |
| Dave Anning, USGS                      | 1998-present         | Charles Kazilek, Life Sciences Vis Lab                     | 1999-present              |
| Barbara Backes, Life Sciences Vis Lab  | 1999-present         | John Keane, Salt River Project                             | 1997-present              |
| Laural Casler, Life Sciences Vis Lab   | 2000-present         | Robert Minckley, Auburn University                         | 1999-2000                 |
| Ken Fossum, USGS                       | 1998-present         | Fred Rainey, Louisiana State University                    |                           |
| Steve Getty, University of New Mexico  | 1998-1999 <i>Res</i> | earch  |                           |
|  | Talla                | :  |                           |
| Michael Baker, P/T Aide/Birder, CES    | 1998-present         | <i>ical Personnel</i><br>Michael Myers, Research Spec, CES | 1998-2000                 |
| Damon Bradbury, Tech, CES              | 1998-1999            | Theodore Oliver, Comp Dbse Spec, CES                       | 1998-2000                 |
| Amalya Budet de Jesus, P/T Tech, CES   | 2000-2000            | Sandra Palais, Seidman Res Inst, ASU                       | 1997-1999<br>1997-present |
| Adam Burdick, Biology                  | 1998-1999            | Wayne Porter, Com Datbse Spec, CES                         | 2000-present              |
| Michael Clary, Tech, CES               | 2000-present         | Seth Paine, P/T Research Tech, CES                         | 2000-present              |
| Shero Holland, Tech, CES               | 1998-2000            | Beverly Rambo, P/T Aide; Birder, CES                       | 1998-present              |
| Thomas Hulen, P/T Aide/Birder, CES     | 1998-1999            | Tom Rex, Seidman Res Inst, ASU                             | 1997-present              |
| Meryl Klein, P/T Tech/Birder, CES      | 1998-1998            | Stephen Rosales, Com Datbse Spec, CES                      | 1999-2000                 |
| Cathy D Kochert, Research Spec, Bio    | 1999-present         | Melissa Rossow, Plant Biology/ Herbrm                      | 1999-1999                 |
| Kelly Lazewski, Tech, CES              | Spring 2000          | C. Scott Smith, IT GIS Lab                                 | 1998-present              |
| Jomarie Lemmer, P/T Birder, CES        | 1999-2000            | Maggie Tseng, Research Spec, Bio/CES                       | 1997-present              |
| Matthew Luck, GIS Research Spec, CES   |                      | Jaqueline Walters, Research Spec, CES                      | 1997-2000                 |
| Alejandria Mejia, Plant Biology/Herbrm |                      | vaquenne (valens, researen spee, ells                      | 1777 2000                 |
| 5 5 65                                 |                      |  |                           |
|  |                      | utreach Personnel  |                           |
| Monica Elser, Education Liaison, CES   | 1998-present         | Peggy Lindauer, Education Liaison, CES                     | 1997-1998                 |
| Lauren Kuby, Community Liaison, CES    | 1998-present         | Charlene Saltz, Env Educ. Coor, CES                        | 2000-present              |
| Kathryn Kyle. Exec Admin, SCENE        | 1997-present         | Susan Williams, Education Liaison, CES                     | 1999-2000                 |
|  | Off                  | ce Personnel   |                           |
|  | Ujji                 |  | 1005                      |

Shirley A. Stapleton, CES 1997-present Cindy D Zisner, CES 1997-present Linda K.Williams, CES 1997-present Kathleen A. Stinchfield, CES/Biology 1997-present Graduate Research Associates Sharolyn Anderson, Geography 1999-present Michelle M Oleksyszyn, Plant Biology 1998-1999 Stephen Ammerman, History 1998-1999 Alanna E Ossa, Anthropology 1998-1999 Todd D Becker, Economics 1998 Gemma Paulo, Economics Spring 1998 Karen E Blevins, Geography Kathleen A Peterson, Plant Biology 1999-2000 1998-1999 Debbie A Brewer, Geography 1999-2000 Jessamy Rango, Biology 1998-present Kevin B Clark, Biology Eva C Reid, Geography -GIS Lab 1999-2000 1998-1999 1998-1999 Martin Roberge, Geography Mark A Compton, Plant Biology 1998-2000 Sarah Robinson, Geological Sciences Jamaica Cousins, Plant Biology 1999-present 1998-present Dixie Z Damrel, Plant Biology 1998-1999 Michael Rogers, Curr/Instruction 1998-1999

| Lisa Dent, Biology<br>Dean Dobberfuhl, Geology<br>Jennifer W Edmonds, Biology<br>Kenneth Fergason, Geology<br>Wei Gao, Geography<br>Root Gorelick, Economics/Biology<br>Dennis C Gosser, Anthropology<br>Dennis Hale, Curr/Instruction<br>Stephen D Holloway, Geology<br>Andrew M Honker<br>Justin S Hoppman, Plng /Lndscp Arch<br>Jeffrey James, Geography<br>G Darrel Jenerette, ASU W Life Sci<br>Michael LaBianca, Sociology<br>Hongyu Liu, Life Sciences, ASUW<br>Matthew A Luck, Biology | Summer 1998<br>1998-1999<br>1998-present<br>1999-2000<br>Spring 1998<br>1999-2000<br>1998-1999<br>1997-1998<br>1997-1998<br>1997-1998<br>1999-present<br>1998-2000<br>Spring 1998<br>1998-present<br>Summer 2000<br>Fall 1997<br>1998-2000 | Bruce Ryan, Plant Biology<br>Samuel Schmieding, History<br>Gina Serignese Woodall, Political Science<br>Diane M Sicotte, Sociology<br>Curtis Sommer, Anthropology<br>Kim Sonderegger, Anthropology<br>L. Brooke McDowell Stabler, Plant Bio<br>William L. Stefanov, Geology<br>Arthur Stiles, Plant Biology<br>Glenn Stuart, Anthropology<br>Anne Sumner, Curr/Instruction<br>Steven J Swanson, Anthropology<br>Wendy Thomas, Geography<br>Niccole Villa, Geography<br>Gretchen Walters, Plant Biology<br>E Christian Wells, Anthropology | Summer 1999<br>1998-1999<br>1999-present<br>1998-present<br>1998-present<br>1998-present<br>1998-present<br>1998-present<br>1999-present<br>1999-present<br>1999-2000<br>1998-1999<br>Spring 1998<br>1998-1999<br>1998-1999 |
|--|--|---|---|
| Eric S Matranga, Geography   | 1999-2000  | Steven Wood, Geological Sciences  | 1998-1998   |
| Wendy A Marussich, Plant Biology<br>Nicole McPherson, Civil/Env Eng<br>Cherie Moritz, Plant Biology/GIS<br>Erin Vining Mueller, Plant Biology  | 1999-present<br>1998-1999<br>Fall 1998<br>1998-1999  | Ying Xu, Civil/Env Eng<br>Angel Zambrano, Plant Biology<br>Torlaf Zschau, Plant Biology   | 1998-present<br>1998-1999<br>1998-1999  |
|  | Other G  | raduate Students  |   |
| Michael Applegarth, Geography<br>Jeremy Buegge, Plant Biology<br>Sheila Conway, GIS Lab<br>Aisha Coppola, Biology<br>John David, ASU W Life Sciences<br>Jenny Drnevich, Bio/Eco Explorers<br>J Richard Fredrickson, Bio/Eco Exp<br>John Frisch, Biology; Ecology Exp<br>Kaberi Kar Gupta, Anthropology   | 1999-present<br>1999-2000<br>1999<br>2000-present<br>1999-2000<br>1998-1999<br>1998-1999<br>1998-1999<br>2000-present  | Randi Mendoza, Bio/Eco Explorers<br>Elena Ortiz-Zuazaga, Bio/Eco Exp<br>John Roach, Biology<br>Nancy Selover, Geography<br>John Schade, Biology<br>Maurice Tatlow, Geography<br>Russ Vose, Geography<br>Jill Welter, Biology  | 1998-1999<br>1998-1999<br>1998-present<br>1999-2000<br>1998 - present<br>1999-present<br>1999-2000<br>1998-present  |
| Joanne C Blank, REU  | Summer 1999  | Matthew de la Pena Mattozzi, REU  | Summer 2000   |
| Shawn A Boone, REU<br>Andy H Chan, REU<br>Noah D Dillard, REU<br>Christopher Farley, REU   | Summer 1999<br>Summer 1998<br>Summer 2000<br>Summer 1998   | Christopher Putnam, REU<br>Erik J Wenninger, REU<br>Selena L Wightman, REU  | Fall 2000<br>Summer 1998<br>Summer 1999   |
|  | Othe   | r Undergrads  |   |
| Juan Beltran, Bird data entry<br>Robert Brant, Biology<br>Matt Bucchin, GIS Lab<br>George Cadiente, Geological Sciences<br>Natalie Case, Hughs BREU; urban lakes<br>Linda Drummond, Plant Biology<br>Esther Ellsworth, Bio/Sty, Eco Explorer<br>Kevin Fantozzi, Life Sci, ASU W<br>Travis Fears, IT/Ecology Exp Web site<br>Ayoola Folarin<br>Jennifer Folsom, IT/Eco Exp Web site<br>Marc Hinze, Biology<br>Moe Moe Htun, Bird data entry   | Summer 2000<br>1999-2000<br>Fall 1998<br>Summer 1999<br>Spring 1999<br>1998-1999   | Katie LeBlanc, Anthro, CES office supp<br>Brian Lutz, Bio/Society, Ecology Exp<br>Lisa C McKelvy, Biology; arthropods<br>Cathryn Meegan, pollen tech; Anthro<br>Robert Mitchell, Biology<br>Tracy Osborn, Civil/Env Eng<br>Chris Patterson, GIS Lab<br>Christopher Putnam<br>Barbara Schmidt, Plant Bio<br>Chris Sommers, IT/Eco Exp Web site<br>Diana Stuart, Res Aide; Birder, CES<br>Maria Tcherepova, Plant Biology<br>Lisa Thompson, CES, office   | 1997-1999<br>1999-present<br>1998-present<br>Summer 2000<br>Spring 1998<br>1998-1998<br>2000-present<br>2000-present<br>Summer 2000<br>1998-1999<br>1999-present<br>Summer 2000<br>1998-present                             |

| Jennifer Hunter, Hughs, urban lakes    | 1999        | Brian Tong, Birder data entry    | 1999-2000 |
|--|-------------|----------------------------------|-----------|
| Lisa Lauver, Civil/Env Eng             | 1998-1999   | Sean Walker, Biology; arthropods | 1998-1999 |
| Christian Lawrence, Biology; arthropod | s 1999-1999 | Jennifer Zachary, Biology        | 1999-2000 |

High school student(s)

Sambo Dul, SCENE research intern1999Juan Gomez, Tempe HS2000

Natalys Ter-Grigoryan, SCENE research intern 1999

## Pre-college teacher(s)

|   |           | nege reacher(s)                           |           |
|---|-----------|---|-----------|
| Robert Atwood, Meyer Elementary         | 1999-2000 | Karen Lee-Price, Moon Mountain School     | 2000      |
| Renee Bachman, W.T. Machan Elem         | 1999-2000 | Jim Little, Rhodes Jr. HS                 | 2000      |
| Joyce Baldwin, Sacaton Middle School    | 1998-2000 | Marjorie McKenzie                         |           |
| Jim Barnette, Zedo Ishikawa Elementary  | 1999-2000 | Jim Manley, Stevenson Elementary          | 1998-2000 |
| Paula Beacom, Lowell Elementary         | 1999-2000 | Mary Martine, Kiva Elementary             | 2000      |
| Chuck Bell, Deer Valley HS              | 1999-2000 | Vickie Massey, Mendoza Elementary         | 1998-2000 |
| Wendy Blasdell, Mountain View HS        | 1999-2000 | Robert Meko, Stevenson Elementary         | 1998-2000 |
| Dave Boomgaard, Brimhall Jr. HS         | 1998-2000 | Stephanie Mihalic, Greenway Mid School    | 2000      |
| Carole Boling, W.T. Machan Elementary   | 1999-2000 | Birgit Musheno, Desert Vista HS           | 1999-2000 |
| Scott Bowling, Discovery Elementary     | 1998-2000 | Donna Palladino, Copper Canyon Elem       | 2000      |
| Sharlene Cardona, Falcon Hill Elem      | 1999-2000 | Gary Patterson, Skyline HS                | 1999-2000 |
| Dave Carpentar, Meyer Elementary        | 1999-2000 | Kathleen Pelley, Evans Elementary         | 1998-2000 |
| Meg Davis, McKemy Middle School         | 1998-2000 | Trish Peters, Pueblo Elementary           | 1999-2000 |
| Joelle Don de Ville, St. Mary's HS      | 1998-200  | Kris Rademacher, Desert Vista High School | 1998-1999 |
| Ed Eberle, Dobson HS                    | 1998-1999 | Nancy Ragle, McKemy Middle School         | 2000      |
| Vickie Eberle, Sunridge Learning Center | 1998-1999 | Lisa Randall, Stevenson Elementary        | 1998-2000 |
| Ann English, Desert Eagle HS            | 1999-2000 | Linda Sargent, Mountain View HS           | 2000      |
| Tad Int-Hout, Desert Harbot Elementary  | 1999-2000 | Darlene Sitzler, Eisenhower Elementary    | 1998-2000 |
| Michelle Fink, Meyer Elementary         | 1998-2000 | Mike Sliskovich, Supai Middle School      | 2000      |
| Ann Flagg, EDU Prize                    | 1999-2000 | Susan Soroka, McKemy Middle School        | 2000      |
| Gerry Foster, Mesquite HS               | 1999-2000 | Kara Steiner, Mendoza Elementary          | 2000      |
| Scott Greenhalgh, Tempe Union HS        | 1999-2000 | Joyce Sterret, Trevor Browne HS           | 1998-2000 |
| Janet Henderson, Deer Valley Mid Schl   | 1999-2000 | Toby Tucker, Fountain Hills HS            | 1998-1999 |
| Susie Huffaker, Meyer Elementary        | 1999-2000 | Michelle Volk, Kyrene Aprende Mid Schl    | 1999-2000 |
| Sue Johnson, The Family School          | 1999-2000 | John Wallace, Mountain View High School   | 1998-2000 |
| Teresa Krause, Mendoza Elementary       | 1998-2000 | Kimberly Wilson, Kyrene Pueblo Mid Schl   | 2000      |
| Larry Langstaff, Hendrix Jr. HS         | 1999-2000 | Susan Wiseman, Arthur M. Hamilton Schl    | 2000      |
| Sharon Langston, Monte Vista Elem       | 1999-2000 |   |           |
| -                                       |           |   |           |

Michelle Bagley, Bird Survey Genine Baker, Bird Survey Mike Baker, Bird Survey Lois Bansberg, Bird Survey Richard Bansber, Bird Survey Barbara Barnes, Bird Survey Millie Billotta, Bird Survey Terry Brodner, Bird Survey Joshua Burns, Bird Survey Adam Burdick, Bird Survey Eleanor Campbell Evie Chadbourn, Bird Survey Marty Chew, Bird Survey Tillie Chew, Bird Survey Marti Cizek, Bird Survey

#### Volunteer Participants

Alta Marvin, Bird Survey Nettie Meyers, Bird Survey Carol McKernan, Bird Survey Jane McNeill, Bird Survey Cathy Merrill, Bird Survey Grace Miller, Bird Survey Sandra Mobley, Bird Survey Carolyn Modeen, Bird Survey Pete Moulten, Bird Survey Roy Muehlberger, Bird Survey Andrea Nesbitt, Bird Survey Laurie Nessel, Bird Survey John Nichol, Bird Survey Maxime Parent, Bird Survey Tom Partel, Bird Survey JoAnn Dalcin, Bird Survey Newilda DeFrance, Bird Survey John Delventhal, Bird Survey Bix DeMaree, Bird Survey Cliff Drowley, Bird Survey Mildred Eade, Bird Survey Vicki Eberle, Bird Survey Amy Elsnic, Vertebrate Species Project Herbert Fibel, Bird Survey Dwayne Fink, Bird Survey Anne Fischer, Bird Survey Craig Fischer, Bird Survey Dick Foegel, Bird Survey Lori Ford, Bird Survey Jim Forrest, Bird Survey Jeanne Frieden, Bird Survey Thomas Gaskill, Bird Survey Alison Grinder, Bird Survey George Hansen, Bird Survey Elizabeth Hatcher, Bird Survey Helen Haukland, Bird Survey Meg Hendrick, Bird Survey Ted Henricks, Bird Survey Jan Hilton, Bird Survey William Karl, Urban Lakes Study Mark Malone, Bird Survey Charlotte Mars, Bird Survey

Bill Peterson, Bird Survey Stella Peterson, Bird Survey Joan Powers, Bird Survey Timothy Price, Bird Survey Peg Purcell, Bird Survey Beverly Rambo, Bird Survey Jennie Rambo, Bird Survey Linda Rawles, Bird Survey Nancy Reed, Bird Survey Diane Rhodes, Bird Survey Steve Rissing, Bird Survey Pat Roberston, Bird Survey Arlene Scheuer, Bird Survey Terry Schulte, Bird Survey Linda Scharf, Bird Survey Beverly Shaver, Bird Survey Norm Shrout, Bird Survey Jim Sommers, Bird Survey Andree Tarby, Bird Survey Lorraine Thompson, Bird Survey Walter Thurber, Bird Survey Juanita Valentyne, Bird Survey Anita Van Auken, Bird Survey Susie Vaught, Bird Survey Cindy West, Bird Survey Alice Williams, Bird Survey Penny Wilson, Bird Survey Marika Witenko, Bird Survey Keith Yett, Bird Survey

#### **Partner organizations:**

#### Phoenix Urban Systemic Initiative: Collaborative Research

Three teachers from the USI who have served as Collaborative Peer Teachers(CPT) have joined the CAP LTER K-12 education program. By virtue of their training in inquiry-based learning and the national reforms in science and math, these teachers naturally facilitate the objectives of the CAP LTER project. In addition, Michael Lang, USI project director, has provided a list of all CPTs who might serve as future participants in the K-12 education program. Lang serves on the K-12/Informal Science Education Advisory Team.

#### Mesa Systemic Initiative: Collaborative Research

Two teachers from the MSI who have served as Collaborative Peer Teachers (CPT) have joined the CAP LTER K-12 education program. By virtue of their training in inquiry-based learning and the national reforms in science and math, these teachers naturally facilitate the objectives of the CAP LTER project. In addition, Bob Box, project director of the MSI, sits on the K/12/Informal Science Education Advisory Team.

#### Arizona Tribal Coalition, UT-CO-AZ-NM-Ru: Collaborative Research

Two teachers from the RS, who served as Collaborative Peer Teachers (CPT), have joined the CAP LTER K-12 education program (one from the Gila River Indian Reservation and one from the Salt River Pima-Maricopa Indian Community). By virtue of their training in inquiry-based learning and the national reforms in science and math, these teachers naturally facilitate the objectives of the CAP LTER project. The coalition also serves on our K-12/Informal Science Education Advisory Team.

#### Desert Botanical Garden: Facilities; Collaborative Research

The Desert Botanical Garden provides one of the collection sites for Ecology Explorers and also serves as one of our long-term sampling sites. A permanent, long-term monitoring, experimental plot was installed to measure net primary productivity as affected by human activities and to obtain the measurements needed to establish allometric relationships. We also initiated "focused field trips" to the DBG in Fall 1999. In addition, the DBG serves on our K-12/Informal Science Education Advisory Team.

#### The Phoenix Zoo: Facilities; Collaborative Research

The Phoenix Zoo provides one of the collection sites for Ecology Explorers. We also worked extensively with the Zoo to develop a focused field trip relating to the bird survey. In addition, the zoo serves on our K-12/Informal Science Education Advisory Team.

#### Arizona Science Center: Facilities; Collaborative Research

The Arizona Science Center, under the leadership of Laura Martin, is a strong partner in our K-12 educational outreach programs. In particular, the Center has been a strong collaborator in the proposal, Down to Earth Science: Graduate Teaching Fellows in K-12 Education, submitted to NSF's directorate for Education and Human Resources. As part of the project, the Center would offer fellows, teachers, and students "focused field trips." They would contribute staff time to develop exhibit "trails" to support what the students would be learning, help teachers guide students, and provide plantarium shows for each visiting group. The Center will participate in focusing student attention on exhibits that relate directly to long-term research. The Science Center also serves on our K-12/Informal Science Education Advisory Team.

#### Arizona Historical Society Museum: Facilities; Collaborative Research

The Historical Society has shown great interest in serving as a "focused field trip" site for our K-12 educational program. In particular, this site offers teachers a place where students can integrate social perspectives with the scientific data they are collecting (land use, cultural history, and demographics).

# Southwest Center for Education and the Natural Environment: In-kind Support; Facilities; Collaborative Research; Personnel Exchanges

The Center for Environmental Studies (CES) and the CAP LTER K-12 education program partners with the Southwest Center for Education and the Natural Environment (SCENE), an organization that calls upon University expertise to provide science-based environmental education to the K-12 community. SCENE links ASU with broader community interests and further strengthens partnerships initiated in CES's other research and outreach activities. The CAP LTER K-12 education team works closely with SCENE to promote programs to teachers. Successful collaborations include: Science Connections, which has brought CAP LTER scientists into K-12 classrooms; Native Habitat Restoration, which has helped schools to create native habitat areas for use as outdoor learning labs and to test CAP LTER protocols; and Research Experiences for High School Students, which has brought gifted students to the ASU campus to work in labs or on field research projects associated with our long-term ecological research project.

#### Tonto National Forest: Collaborative Research

The Tonto National Forest actively participates in the CAP LTER project by allowing long-term sampling to take place on TNF land and by attending meetings of interest, including the monthly All Scientist Council Meetings. We are currently collaborating with the Sycamore Creek Riparian site to develop an environmental education program.

#### Arizona Public Service: In-kind Support; Collaborative Research

Louise Moskowitz, education program coordinator for APS, a publicly owned power company, has pledged to provide computer equipment and software to CAP LTER K-12 teachers whose schools have minimal computer support. In addition, the CAP LTER Education Liaisons inform teachers about the APS Teacher Venture Grant, as well as other educational opportunities offered through APS.

#### Maricopa Community Colleges: Collaborative Research

The MCC District, through the Urban Systemic Initiative, partners with CAP LTER on inquiry-based learning objectives. In addition, the District serves on our K-12/Informal Science Education Advisory Team.

#### Motorola: In-kind Support; Collaborative Research

Motorola has been an instrumental partner in CAP LTER outreach activities. Motorola continues to: 1) fund an educational liaison position; 2) design logos, exhibit displays, bookmarks, and associated communications materials for the <u>Ecology Explorers</u> program; 3) work with project staff to design and produce our newsletter; and 4) contribute in-kind contributions (computers, as well as design, production, and printing costs of the newsletters and other materials).

#### Salt River Project: Facilities; Collaborative Research; Personnel Exchanges

The Salt River Project (SRP) is a semipublic organization responsible for the management of water in the metropolitan area for public, industrial, and agricultural use. It is also one of two major electrical energy suppliers for the region. The CAP LTER project has a long-term research and outreach relationship with SRP, and they have been a crucial partner in a number of our pilot projects. SRP greatly facilitated the work of the <u>Historic Land Use Team</u> in Phase I of their study, which involved capturing desert, agriculture, and urban land uses for the Phoenix metropolitan area. SRP's involvement in this study helped to produce maps and tables of generalized land use for the years 1912, 1934, 1955, 1975, and 1995. In addition, SRP has contributed greatly to the nitrogen mass balance study by providing data on groundwater nitrate levels, daily flows in canals and laterals, and water deliveries and irrigated acreage at 240 "gates" within their system. They have also contributed data to a separate groundwater nitrogen mass <u>balance</u> project. Representatives from SRP attend our monthly All Scientist Council meetings and meet regularly with project scientists to discuss common concerns.

#### Arizona Dept. of Environmental Quality: Facilities; Collaborative Research

ADEQ has been a primary partner in collaborative proposals submitted to the EPA's EMPACT program that seek funding to provide Phoenix communities with real-time environmental information (in this case, air quality information). In addition, one of the main sites for the CAP LTER atmospheric deposition study is located at ADEQ's SuperSite. As part of their involvement in the study, ADEQ measures concentrations of airborne pollutants.

#### U.S. Geological Survey: Facilities; Collaborative Research

The USGS collaborated with the <u>Historic Land Use Team</u> in Phase I of their study, which involved capturing desert, agriculture, and urban land uses for the Phoenix metropolitan area. Their involvement helped to produce maps and tables of generalized land use for the years 1912, 1934, 1955, 1975, and 1995. As part of our <u>long-term water monitoring</u> project (WMP), we are monitoring several USGS NAWQA sites in our goal of measuring the chemistry of surface waters upstream, downstream, and within the Phoenix metropolitan area. CAP LTER scientists are also collaborating with the USGS on studies of water quality and storm sampling. Lastly, data from USGS has been acquired and converted to formats and/or projections compatible for use in LTER research.

#### City of Phoenix: Facilities; Collaborative Research

The City of Phoenix has issued blanket permission for CAP LTER to conduct fieldwork in the city's extensive park system, including at South Mountain Park. The <u>urban fringe infrastructure</u> project, which is in its initial phase, has obtained permission from the City of Phoenix to use water and sewer infrastructure information in the form of paper plats and electronic files. In addition, representatives from various city agencies have served as information resources to CAP LTER project personnel.

#### City of Scottsdale: Collaborative Research

The City of Scottsdale has entered into an agreement with CAP LTER to conduct a nutrient limitation study at Indian Bend Wash. The study is expected to yield useful data that may help in the management of algal growth. In addition, representatives from the Environmental Management have served as information resources to CAP LTER personnel, as well as partners in numerous grant proposals.

#### The City of Tempe: Collaborative Research

The City of Tempe has partnered with CAP LTER in the nitrogen balance study, particularly in allowing access to stormwater retention basins and to non-retention areas for purposes of sampling soil and stormwater. In addition, city representatives have served as information resources to CAP LTER personnel.

#### U.S. Dept. of Agriculture: Collaborative Research

The USDA/Maricopa County Cooperative Extension Service provided curriculum materials for the CAP LTER summer internships and acts as a resource to participating teachers.

#### U.S. Forest Service: Facilities; Collaborative Research

The USFS has granted us access to numerous locations in the Tonto National Forest. Locating sampling sites on land adjacent to the city has enabled us to establish control sites for monitoring ecological variables.

#### Flood Control District of Maricopa Co.: Collaborative Research

We are collaborating and sharing data with the Flood Control District in projects related to storm hydrology and stormwater chemistry.

#### Arizona State Land Dept.: Facilities; Collaborative Research

The Land Department has been very helpful in providing CAP LTER access to areas under their jurisdiction. In addition, project scientists have collaborated with land department personnel on a study of insect communities on creosote bushes.

#### Pueblo Grande Museum: Collaborative Research

The museum serves on our K-12/Informal Science Education Advisory Team.

#### Tempe Union High School District: Collaborative Research

Teachers and students from this district (and those below) participate in the following Ecology Explorer activities: 1) summer internships for teachers; 2) scientist visits to classrooms; 3) data entry into the Ecology Explorers Web site; 4) opportunities to participate in CAP LTER poster sessions and regional science fairs; and 5) schoolyards as sites for gathering CAP LTER ecological data.

#### Tempe Elementary School District: Collaborative Research

Teachers and students from this district participate in Ecology Explorers.

#### CAP LTER Annual Report, 2000

*Peoria Unified School District: Collaborative Research* Teachers and students from this district participate in Ecology Explorers.

*Deer Valley High School District: Collaborative Research* Teachers and students from this district participate in Ecology Explorers.

*Glendale School District: Collaborative Research* Teachers and students from this district participate in Ecology Explorers.

*Phoenix Elementary School District: Collaborative Research* Teachers and students from this district participate in Ecology Explorers.

*Creighton School District: Collaborative Research* Teachers and students from this district participate in Ecology Explorers.

*Phoenix Union High School District: Collaborative Research* Teachers and students from this district participate in Ecology Explorers.

*Mesa Public Schools: Collaborative Research* Teachers and students from this district participate in Ecology Explorers.

*Fountain Hills High School District: Collaborative Research* Teachers and students from this district participate in Ecology Explorers.

*St. Mary's High School: Collaborative Research* Teachers and students from this district participate in Ecology Explorers.

*Gilbert High School District: Collaborative Research* Teachers and students from this district participate in Ecology Explorers.

*Gila River Community Schools: Collaborative Research* Teachers and students from this district participate in Ecology Explorers.

Salt River Pima-Maricopa Indian Community: Collaborative Research Teachers and students from this district participate in Ecology Explorers.

#### Maricopa County Parks and Recreation Department: Collaborative Research

Our K-12 education program has entered into a full partnership with the MPRD's Desert Outdoor Center, an environmental education facility located at Lake Pleasant, in the Sonoran Desert north of Phoneix. CAP LTER scientists have established collections sites at the center, where staff will integrate K-12 protocols into their program. Data will be input onsite, in their computer facility. For teachers involved in CAP LTER research, data collected from this rural site will allow for comparisons to their urban schoolyard sites.

#### Arizona Geographic Alliance: Collaborative Research

The Arizona Geographic Alliance, coordinated by the ASU Geography Department, provides teacher workshop materials for our teacher internship program. The alliance also serves on our K-12/Informal Science Education Advisory Team.

#### AZ Collaborative for Excellence in Preparation: Collaborative Research

ACEPT, on the ASU campus, advises our K-12 outreach program on inquiry-based materials for teacher internships. The collaborative also serves on our K-12/Informal Science Education Advisory Team.

#### Office of Youth Preparation: Collaborative Research

The Office of Youth Preparation at ASU, serves as an advisor to the CAP LTER K-12 program for developing inquiry-based materials for teacher internships. The OYP also serves on our K-12/Informal Science Education Advisory Team.

# Arizona School Services through Education Technology: Collaborative Research ASSET, located at ASU, serves on our K-12/Informal Science Education Advisory Team.

#### Office of Research Publications: Collaborative Research

This ASU office publishes a 4-color magazine, *Chain Reaction*, as well as science books and materials related to the Sonoran Desert ecology for the K-12 community. These materials were provided to the CAP LTER teacher workshops. The collaborative also serves on our K-12/Informal Science Education Advisory Team.

#### Maricopa Association of Governments: Collaborative Research

MAG, consisting of the 24 incorporated cites and towns within Maricopa County, 2 Indian communities, and Maricopa County, has been an integral partner to the CAP LTER project. They have supported the project by supplying GIS information and data that they use to support their regional planning eforts. Rita Walton, MAG's policy and information manager, works with the Land Use Change Team and was co-author of a CAP LTER study on land consumption and absorption rates. MAG continues to collaborate on CAP LTER investigations into growth planning, land-use projections, open space implementation, and environmental programs.

#### Arizona Department of Water Resources: Collaborative Research

The ADWR collaborated with the Historic Land Use Team in Phase I of their study, which involved capturing desert, agriculture, and urban land uses for the Phoenix metropolitan area. Their involvement in this study helped to produce maps and tables of generalized land use for the years 1912, 1934, 1955, 1975, and 1995.

#### Other collaborators:

The following businesses/organizations/agencies have given the CAP LTER project permission to conduct long-term monitoring of ecological variables on their sites:

Arizona Department of Environmental Quality Arizona Public Service Arizona Department of Transportation Arizona State Land Department Arizona State Parks City of Phoenix City of Phoenix City of Chandler City of Scottsdale City of Tempe Desert Botanical Garden Duncan Family Farms Flood Control District of Maricopa County

Honeywell Insight Enterprises Intel Maricopa County Department of Environmental Services Maricopa County Parks and Recreation Department Morrison Brothers Ranch **Rogers Brothers Farms** Salt River Project Sonoma Farms, Inc. Tempe Union High School District Tonto National Forest Town of Fountain Hills **US** Forest Service US Geological Survey Valley Lutheran Hospital Dobson Ranch Homeowners Association Dawn Lake Homeowners Association Las Brisas Homeowners Association Val Vista Lakes Community Association Ocotillo Homeowner Association

## Appendix A. CAP LTER Projects

| -  | Team | Title   | Project Type                 | Participants*   | Start Date            | Status        |
|----|------|---|------------------------------|---|-----------------------|---------------|
|    |      | *Lead PI listed first, student research associates in parenthese  | es (), techs/field assts. in | n brackets [], italics indicate former partic   | ipants in ongoing pro | ojects        |
| 1  | DB   | Establish pilot GIS database  | Data synthesis               | Fry, McCartney, Wu, Wentz (Gao,<br>Maruffo, Swanson, Wells)   | Fall 97               | Completed     |
| 2  | DB   | Using Remote Sensing to Define Patch Typology   | One time                     | <i>Ramsey</i> , Christensen, Hope,<br>Burns, Wu, Gober (Stefanov)   | Fall 97               | Ongoing       |
| 3  | LU   | Urban Fringe Morphology   | One time                     | Burns, Gober, Walton, Knowles-<br>Yanez (James, Blevins)  | Spring 98             | Completed     |
| 4  | DB   | Modeling: Initial Structure and Work on GIS   | Data synthesis               | Wu (Luck)   | Spring 98             | Ongoing       |
| 5  | GE   | Century-scale Channel Change  | One time                     | Graf (Roberge)  | Spring 98             | Completed     |
| 6  | GE   | Quaternary Geomorphology Study and Data<br>Synthesis  | One time                     | Arrowsmith (Robinson, Wood,<br>Holloway)  | Spring 98             | Completed     |
| 7  | NU   | Nutrients and Data Synthesis, Mass Balance  | Data synthesis               | Hope, Baker, McCartney (Ying, Lauver, McPherson)  | Spring 98             | Completed     |
| 8  | NU   | Aquatic Core Monitoring (Continuation of NAWQA)   | Long term                    | Hope, Grimm, Baker (Edmonds)  | Fall 97               | Ongoing       |
| 9  | NU   | Lichen Resurvey with Heavy Metal Analysis   | Repeat experiment            | Gries, Nash, Getty (Zschau, Zambrano)   | Spring 98             | Completed     |
| 10 | PO   | Pilot Arthropod Sampling  | Long term                    | Faeth, Fagan, McIntyre, Shochat, (Rango) [Tseng, McKelvy, Stuart]   | Spring 98             | Completed     |
| 11 | PO   | Plant Survey of Current Vegetation  | Data synthesis               | Scheiner (Stiles)   | Spring 98             | Ongoing       |
| 12 | PO   | Bird Survey with Data Synthesis   | Data synthesis               | Hostetler, Katti, Pearson, Ohmart,<br>Deviche [Stuart, Rambo, Hulen,<br>Lemmer, Bachman]  | Spring 98             | Ongoing       |
| 13 | ED   | Ecology Explorers   | Long Term                    | Staley, <i>Lindauer</i> , Elser, Williams, Kyle ( <i>Hale, Rogers</i> , Sumners)  | Fall 97               | Ongoing       |
| 14 | ОМ   | Comparison Among Residential Patch Transition<br>Types; Before-After  | One time                     | Martin, Brazel, Burns (Stabler, Peterson, Blank)  | Spring 98             | Completed     |
| 15 | DI   | General Model of Urban Fire Ecology   | One time                     | Pyne (Schmieding, Ammerman)   | Summer 98             | Completed     |
| 16 | GE   | Historic Records of Climate in Valley   | One time                     | Balling   | Spring 98             | Not conducted |
| 17 | LU   | Hohokam Canals as Multi-Use Facilities  | One time                     | Spielmann, Rice (Sonderegger)   | Spring 98             | Pending       |
| 18 | HU   | Economic Analysis, Open Space   | One time                     | Hogan, Ormiston (Becker)  | Spring 98             | Completed     |
| 19 | LU   | Historical Land Use Database  | Long term                    | Redman, <i>Knowles-Yanez</i> , Fry,<br>McCartney, Keane ( <i>Moritz</i> , Reid,<br>Hoppman) [Smith]   | Summer 98             | Ongoing       |
| 20 | GE   | Multi-Temporal Remote-Sensing Data Acquisition for<br>CAP LTER Land Cover/Land Use Monitoring and<br>Modeling | Data synthesis               | Ramsey, Wu, Burns, (Stefanov)   | Summer 98             | Completed     |
| 21 | PP   | Above and Below Ground Estimates of Urban Plant<br>Biomass  | Repeat experiment            | Klopatek, Klopatek  | Summer 98             | Not conducted |
| 22 | PO   | Assessing Biodiversity of Arbuscular Mycorrhizal Fungi  | Repeat experiment            | Stutz, Martin (Cousins)   | Summer 98             | Ongoing       |
| 23 |      | Vertebrate Species Composition of Remnant Desert<br>Islands within Urban Phoenix                              | One time                     | Ohmart, Clark   | Summer 98             | Completed     |
| 24 | NU   | Urban Lakes: Recipient Systems for Nutrients and<br>Contaminants  | Long term                    | Sommerfeld (Compton, Hunter,<br>Case) [Holland, Myers, Bradbury,<br>Walters, Karl]  | Summer 98             | Completed     |
| 25 | PO   | Scorpions in Urban Environments   | One time                     | McIntyre  | Fall 98               | Completed     |
| 26 | PO   | Effects of Urban Horticulture on Insect Pollinator<br>Community Structure                                     | One time                     | Hostetler/McIntyre [sample<br>collection: Compton, Hope,<br>Stabler, Naegeli, Rango, Rissing,<br>Stefanov, Stiles, Walters, Wells,<br>Williams, Zhu, Bradbury, Holland,<br>Meyers; taxonomic id, Minckley]  | Fall 98               | Completed     |
| 27 | PO   | Survey 200  | Long term                    | Redman, Grimm, Hope, Gries,<br>Carroll, Zhu, McCartney (Stabler,<br>Stiles) [Rosales, Myers, Clary,<br>Lemmer, Budet de Jesus, Paine,<br>Tseng, Walters, Kochert] other:<br>Martin, Green, Scheiner, Brazel,<br>McIntyre, Faeth, Nelson, Burns,<br>Katti, Shochat, Stuart, Rainey | Spring 99             | Ongoing       |
| 28 | NU   | Urban Storm Runoff  |                              | Hope, Naegely, Grimm  | Spring 99             | Completed     |
| 29 | LU   | Are Microclimates Sustainable on the Urban Periphery of Phoenix, Arizona?                                     | One time                     | Brazel (Anderson)   | Fall 98               | Ongoing       |
| 30 | GE   | Decade-Scale Change by Channel Eng: The Rio<br>Salado (Tempe Town Lake) ProjectHydrogeologic<br>component     | One time                     | Arrowsmith, Tyburczy (Fergason)   | Fall 98               | Completed     |
| 31 | NU   | Atmospheric Deposition  | Long term                    | Hope, Grimm, Anderson [Clary,<br>Paine, <i>Holland, Bradbury</i> ]<br>( <i>Boone</i> )  | Fall 98               | Ongoing       |

## CAP LTER Annual Report, 2000

| 32 | HU | Environmental Risk   | Long term      | Bolin, Hackett, Pijawka, Sadalla,<br>van der Leeuw, Nelson (Brewer,<br>Mtranga, Sicotte)             | Fall 98     | Ongoing   |
|----|----|--|----------------|--|-------------|-----------|
| 33 | PO | Backyard Bird Survey   | Long term      | Hostetler, Katti, Shochat,<br>Pearsom. Ohmart, Deviche<br>[Stuart, Rambo, Hulen, Lemmer,<br>Bachman] | Spring 98   | Ongoing   |
| 34 | PO | Point Count Bird Censusing   | Long term      | Hostetler, Katti, Shochat,<br>Pearsom. Ohmart, Deviche<br>[Stuart, Rambo, Hulen, Lemmer,<br>Bachman] | Summer 98   | Ongoing   |
| 35 | NU | Canal Study  | One time       | Grimm, Hope (Roach)  | Summer 99   | Completed |
| 36 | PO | Bruchid Beetle Study   | Long term      | Craig (Wallace)  | Spring 98   | Ongoing   |
| 37 | LU | Spatial/Temporal Change of Climate/Air Quality in Relation to Urban Fringe Development   | One time       | Brazel, (Selover, Vose)  | Summer 99   | Ongoing   |
| 38 | GE | Prediction Model of the Presence of Bedrock<br>Pediments vs. Alluvial Slopes   | One time       | (Applegarth) Dorn, Brazel  | Spring 00   | Ongoing   |
| 39 | LU | Urban Fringe Infrastructure Morphology   | One time       | Burns, Nelson (Sun)  | Spring 00   | Ongoing   |
| 40 | HU | A River Used to Run Through It: Water Use and Flooding in Phoenix  | One time       | Honker   | Spring 00   | Ongoing   |
| 41 | HU | Phoenix Area Social Survey   |                | Harlan, Nelson, Hackett, Sadalla, Bolin, Pijawka, Hogan, Rex, Kirby                                  | Spring 00   | Ongoing   |
| 42 | LU | Gender and Racial/Ethnic Inequality in Postindustrial<br>Urban Labor Markets: A Spatial and Sectoral Analysis<br>of Employment Changes | One time       | Nelson, Harlan (Sicotte,<br>LaBianca)  | Spring 00   | Ongoing   |
| 43 | HU | Dynamic Political Institutions and Water Policy in<br>Central Arizona - Phoenix  | One time       | Krutz (Serignese)  | Summer 00   | Ongoing   |
| 44 | NU | Nutrient Transport and Retention in Urban Watersheds   | One time       | Grimm, Boyers, Hope, Zhu,<br>(Roach, Jennerette, Coppola,<br>Dillard, Zachary)                       | Spring 2000 | Ongoing   |
| 45 | HU | Social Area Analysis   | One time       | Nelson, Martin   | Summer 00   | Ongoing   |
| 46 | PO | The Effects of Urbanization on Reproduction in Birds   | One time       | Katti, Deviche   | Summer 00   | Ongoing   |
| 47 | PO | Plant Species Richness Patterns in the CAP LTER<br>Area (initially part of project 11)   | Data synthesis | Pinkava, Landrum, (Damrel)   | Spring 98   | Completed |
| 48 | PP | Effects of Urban Ground Cover on Microclimate and Landscape Plant Performance (initially part of project 14)                           | One time       | Day, (Vining Mueller)  | Spring 98   | Completed |
| 49 | LU | Land Use Effects on Temperature and Humidity along<br>a Urban-Rural Transect Gradient (initially part of<br>project 14)                | One time       | Martin, Brazel (Stabler)   | Summer 98   | Completed |
| 50 | ОМ |  | One time       | (Oleksyszyn) Green   | Spring 98   | Completed |
| 51 | PP | Landscape Water Use Efficiency (initially part of project 14)  | One time       | Stabler, Martin  | Spring 98   | Completed |